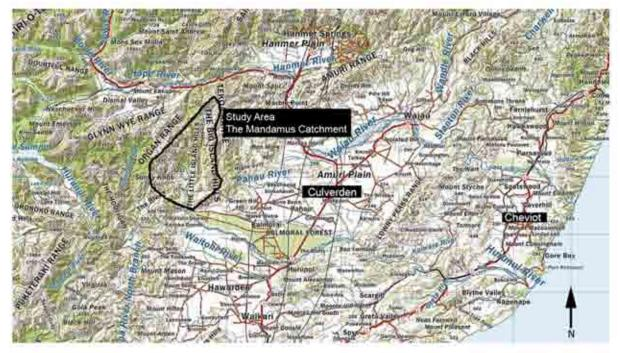


Contents

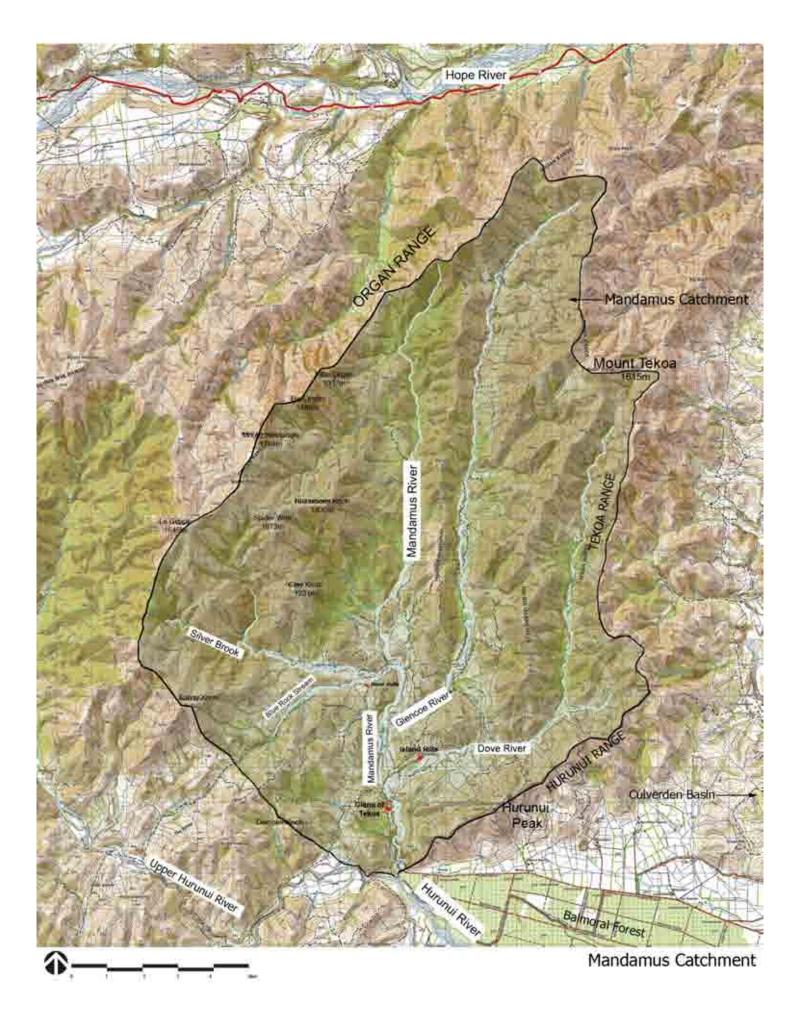
	page
Study Area	3
Location Map	4
Hurunui District Plan	5
Conservation Land	6
Land	7-10
Geomorphology	11-14
Land Types	15-22
Flora and Fauna	23-27
Property Ownership	28
Settlement of the Mandamus	29
Glens of Tekoa History	30
Island Hills History	31
Historical Timeline	33-35
Historic Buildings and Places	36-38
Physical Connections	39-41
Cultural	42
Art	43-46
Connections with Place	48-51
Bibliography	53
Appendices	54
-Plant species	55-58
-Vegetation table	59
-McRae genealogical tree	60
5 5	

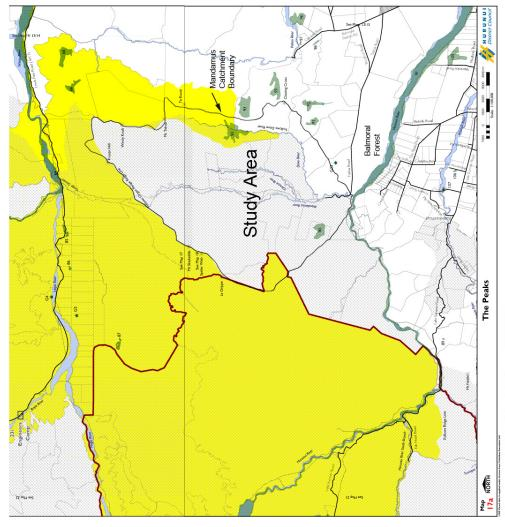


- Location The Mandamus Catchment is located in North Canterbury Inland from Culverden and about 80 km north of Christchurch, between the Waiau and Hurunui Rivers. The study area is situated on the north bank of the Hurunui River north-west of the Balmoral Forest. It is situated in the hills flanking the South Island's alpine spine.
- Catchment The Catchment covers the valley floors and mountainous country between the Waiau and Hurunul Rivers in North Canterbury. The Mandamus Catchment drains into the Upper Hurunui River. The Catchment gathers the Glencoe, Dove and Silver Brook Rivers and headwater tributaries of the Mandamus River. The western flank of the Tekoa Range and Mt Tekoa and the eastern side of the Organ Range bound the area. The Catchment extends from 390m asl in the valley floors, up to 1600m asl on the Tekoa and Organ Ranges.

To the north and west the study area is surrounded by high altitude, often snow-capped, mountains. To the west and north are the Organ Range, Mt Skedaddle, Nicholsons Knob, Clay Knob, and La Grippe. The Hurunui and Tekoa Ranges border the east. The ridge of the Hurunui Range in the east separates the Catchment from the Amuri/Culverden Basin.







, Mandamus Catchment Boundary

Study Area



Rural Management Areas (maps 'a')

Significant/ Potentially Significant 🔺 or

Natural Area

Outstanding Landscape

Hurunui Lakes Management Area

Definite Active Fault Trace

Definite Fault Trace

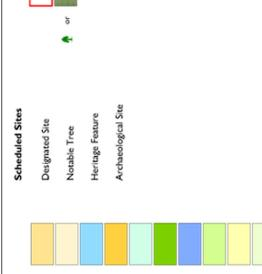
Forestry Management Area

The Peaks The Peaks

da <mark>1</mark>

NORTH

Balmoral Forest ō





Soft Rock Downlands

Major River Valleys

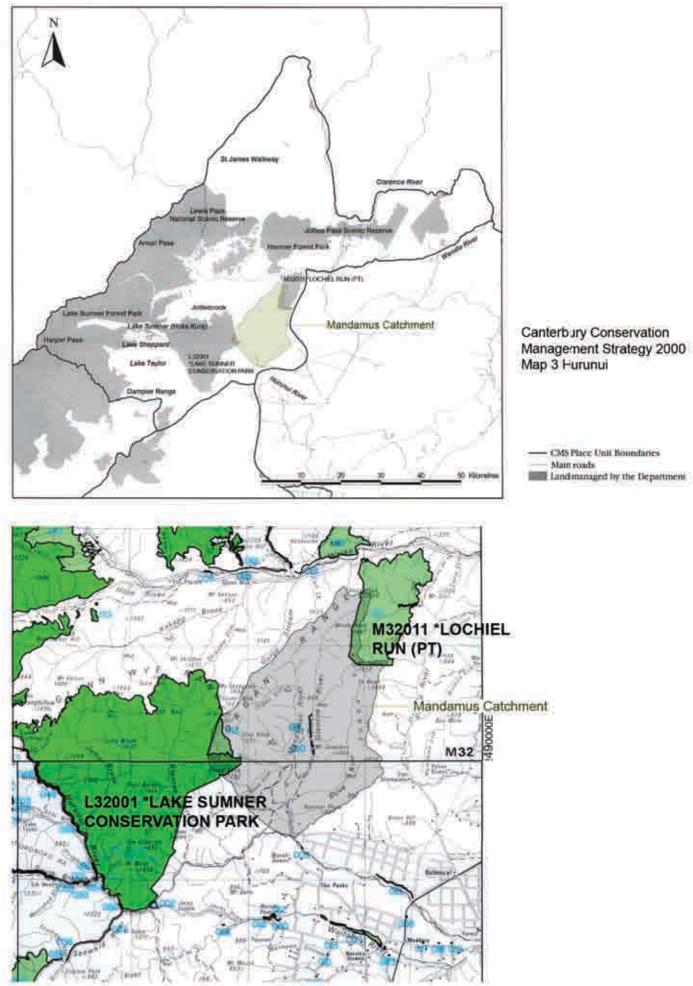
Main Divide

Mountain Ranges

Coastal Environment Management Area

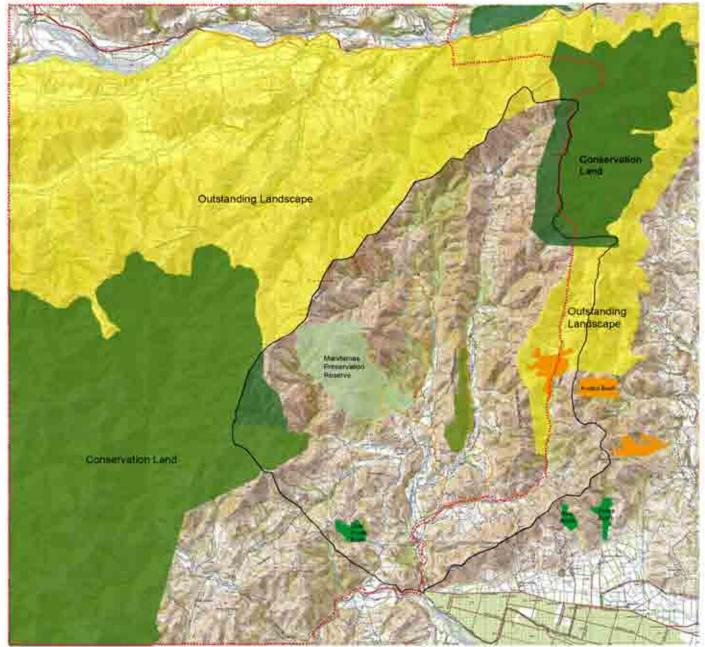
Possible Minor or Propagating Fault Trace ---

Plains



Canterbury Conservation Management Strategy 2000 Sheet 1 Lewis and Sheet 4 Mount Thomas

Identified areas within the Mandamus Catchment



Hurunui District Plan 2007



Outstanding Landscape

Significant Natural Areas

Coal Creek Bush

Smallish patch of upper-lowland beech forest on steep hillslopes and along a narrow gully.

Gills Bush and Home Bush

Two smallish patches of beech forest on steep, eroding hillslopes along 2 narrow gullies

Potentially Significant Natural Areas

Awatui Bush

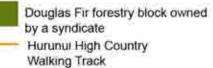
3 moderate patches of upper lowland to montane mixed beech forest on steep hillslopes and along steep narrow gullies.



Conservation Land (Department of Conservation)

衙

Queen Elizabeth II National Trust Mandamus Preservation Reserve



Forestry Management Area

Land Status

The study area encompasses areas of land which have particular values and levels of importance. The map opposite shows these areas and their physical connection with the study area.

Department of Conservation:

Department of Conservation (DOC) Land is seen to the left of the area which is Lake Sumner Conservation Park. This land has natural significance, some of which is within the Mandamus Catchment. In the top of the Catchment is Lochiel Run also owned by DOC. Some of this land is also within the Catchment.

Queen Elizabeth National Trust:

The QE II National Trust has a registered open space covenant known as the Mandamus Preservation Reserve owned by Island Hills Station Limited. The size of the covenant is 600.9470 hectares and was registered on 2 November 1992.

Hurunui District Plan:

There are areas which the Hurunui District Council in its Plan outlines as being either outstanding landscape (OL) or significant natural areas. These significant natural areas are Awatui Bush, Home Bush, Gills Bush and Coal Creek Bush. They are within or near the Catchment.

The area in the upper region of the Dove River is within the Outstanding Landscape as defined in the Hurunui District Plan, the rest of the Mandamus Catchment has not received this classification.



Mandamus River in the foreground, Nicholsons Knob (1430m) and Mt Skeddadle (1704) against the skyline

A visit to the Mandamus


Today the Mandamus Catchment is a diverse and beautiful area of high country. Upon leaving state highway 7, Tekoa Road leads up past the Balmoral Block, forestry works and other farms and stations until the tarseal peters out and the gravel continues, winding up the valley. Once over the first bridge you squeeze through the gorge with its striking rocky vertical sides. The rocky formations above the incised Mandamus River reveal past geological movements of rock landslides and tectonic uplift which has occurred. The Mandamus River sits below the road; a farmer on horseback moves a small herd of cattle up the braided river bed. Old buildings and old farm equipment relics, large barns, men working and barking dogs greet you, providing a snippet into a long tradition of a rural farming life on the Glens of Tekoa Station. Over another bridge spanning the Mandamus River and you continue through to the Island Hills Station.

Once you venture past the dwellings and core farming activity of Island Hills, the landscape opens up and the sky dominates, creating a feeling of smallness amongst a huge majestic landscape. The gently sloping land in the lower areas is farmed with sheep and cattle grazing alongside patches of scrub and matagouri. Broom blooms yellow on the Tekoa hillsides in the lower Catchment. The Hurunui Range rises to the right with greywacke and argillite bursting through the hillsides. The distant ranges of the Southern Alps and the Organ Range frame the valley on the skyline. The smooth grassed paddocks divide the lower sections of the Catchment and provide a spectacular contrast with the craggy tops, and dense forested areas along the flanks of the ranges.

The Dove and Glencoe Rivers are incised with terraces on either side, the braided river beds snake through the landscape and continue into the upper valleys as the sides get steeper and more densely forested. In the lower areas of the Catchment the rivers are grazed right up to the edge with exotic species and weeds bordering the rippling waters. On the Mandamus River deep pools of clear water form, in contrast to the moving channels of the braided bed. As you venture deeper into the Catchment the grassed paddocks are invaded and inhabited by matagouri and kanuka scrub. Deeper still and the beech thickly dominates the stream edges and valley sides.

The horizon constantly provides views towards the Organ Range and other peaks, which form a stunning expressive ridgeline bare of forest vegetation; instead scree and alpine species appear. Rocky ridges of greywacke rock are exposed on the tops of the mountain ranges due to the severity of the erosion. In the far distance snowcapped mountains and rocky ranges add to the growing feeling of being within an isolated and beautiful place.

Jessica Liddle



From Island Hills looking over the Dove River (left middle) above its confluence with the Mandamus. Middle distance the Mandamus River winds past Glens of Tekoa Station through its gorge to join the Hurunui River. 1950's.

Geomorphology

The Mandamus Catchment has some of the most diverse and interesting geology in the region, predominately greywacke and argillite with volcanics and limestone. Much of the upper area is steep and erosion-prone country with gentle sloping country down in the valleys. The Tekoa and Organ Ranges are very prominent with steep shattered mountains, comprising extensive screes, and gully and sheet erosion (Harding.M No.98/107 1998). Many rivers and streams cut through the landscape, tributary streams are steep and incised up in the upper study area. Rivers and streams in the main valleys are more gentle and broad, with river terraces and movement of the river channel evident.

To the north runs the Hope Fault (Waiau Valley) and in the bottom of the study area there are four faults, the Esk, Island Hills, Hurunui and Waitohi Downs Faults. From the top to the bottom of the study area there are significant changes from higher-rainfall forested valleys in the west and north, down to depleted lower-rainfall valleys and small ranges in the south and east.

The rocks in the Island Hills area comprise conglomerates, sandstones, mudstones, limestones and volcanogenic deposits of late Cretaceous to Pleistocene age. These overlie the basement rocks greywacke and argillite of the Triassic to early Cretaceous period. With the pressure from tectonic movement and folding and faulting the rock sequence is complexly deformed. This is seen in many of the rocks shape and structure which are found in the Mandamus Catchment. The mid Cretaceous Mandamus Intrusive rocks (of synite and gabbro) containing sedimentary rocks form the Hurunui Peak ridge (R.J.Mould 1992). Spectacular outcrops of finely-bedded greywacke and argillite are seen in the Glencoe Valley and on the western flanks of Mt Tekoa, and the aptly named Organ Range (Harding.M No.98/107 1998).

During the late Cretaceous to late Tertiary period the Catchment was submerged under the sea. The fossiliforous sediments deposited in this marine environment represent some of the most westerly deposits of Cretaceous - Tertiary rocks. The area is used by second year geology students from Canterbury University for field studies.



The Organ Range is made up of Torlesse (greywacke) rock. It got its name due to the severity of the erosion making the range look like organ flutes.





Mt Hurunui and the Hurunui Range (Glens of Tekoa). There is much exposed rock on the sides of the hills which is a result of the uplift by the faults below.





Mandamus River These photos show the incising of the Mandamus River into the resistant bedrock

Geology Map New Zealand Geological Survey, Department of Scientific and Industrial Research 1964 Sheet 18, Hurunui



- Syenite (Hunanui Peak) and gabbro (Dove River) MANDAMUS INTRUSIVES
- Glacial outwash gravel, kame terrace despoits: local fain and river appractation gravels
- White mutdy imestone, basal coal measures overlain by glauconitic sitisfone and sandstone
- Predominadely limentone
- 2 Liniestone
- . Strongly indurated, mostly graded-bedded greywacks and argilitie, with bads of basic volcanics
- Moderately indurated, mostly graded-bedded greywacke and arginte, with betts of basic volcanics

ManSamus catchment Katapo Fault



A photograph of the landslide debris on the ter race surface above the Mandamus River. (R.J.Mould 1992)

Landslides

Within the Mandamus area there have been two large landslides in the Torlesse Supergroup sandstone and syenite basement rocks. The landslides involved sliding and rolling of large blocks of rock, because of the large size and proximity (20km) to the major faults of the area they are assumed to be seismically triggered. This event happened sometime in the late Holocene age and it appears the debris from the landslide dammed the Mandamus River forcing the river to incise into the toe of the debris. A distinct meander is seen in the river's present channel upstream from the landslide site. It is possible to see the landslide debris which overlays the Culverden Terrace surface on the Mandamus River.

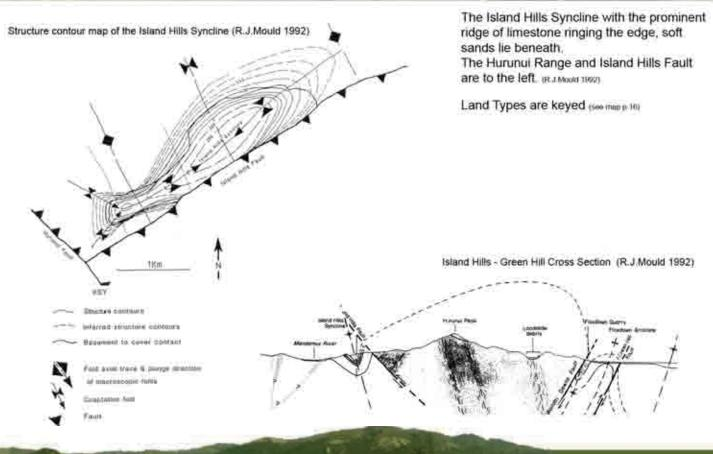
Another major landslide at Korari Downs also occured in the late Holocene age. It would have taken a large earthquake, possibly greater than 6.5 on the richter scale, to create these massive landslides (R.J.Mould 1992).

Due to the tectonic nature of the area and the level of seismic activity there is a risk to the inhabitants in the Culverden Basin. Landslides and possible damming of rivers which may lead to flooding are the greatest risks (R.J.Mould 1992).

Island Hills Syncline

A plunging syncline called the Island Hills Syncline (on Glens Of Tekoa). This is often referred to as 'the crater' but it is actually a syncline or fold in the earth's plates. The syncline is ringed by a cap of resistant limestone which forms the crest of an isolated trough-like hill.





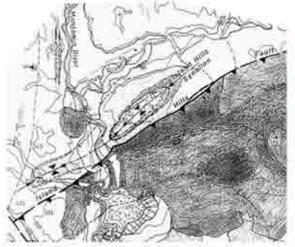
Faults

The Island Hills Fault is atypical of the faulting in this Catchment because it dips to the south east. The fault thrusts basement rocks of the Mandamus Igneous Complex and Torlesse Supergroup over the steepened limb of a syncline developed in the cover rocks.

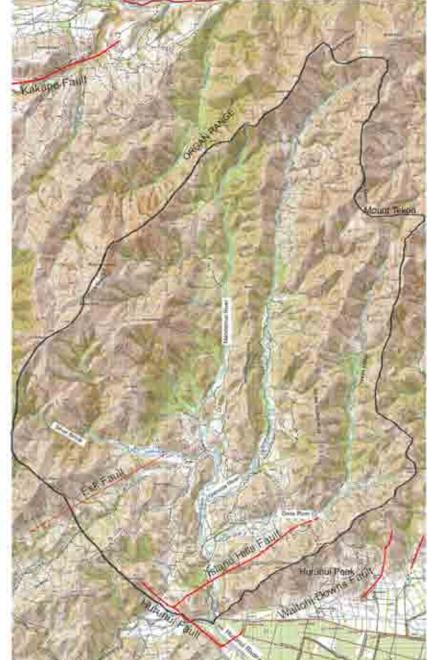
Other faults in the area are the Esk, Waitohi Downs and Hurunui Faults. These have created the landforms seen in the Mandamus Catchment. The exposed rocks, tilted planes of bedrock, and steep mountains are all formed by the uplift and movement of the faults below the basement rock (R.J.Mould 1992).



Photograph of orthogonal joints in the limestone on the Island Hills Syncline (R.J.Mould 1992).



A diagram of the Island Hills Fault and Syncline (R.J.Mould 1992).

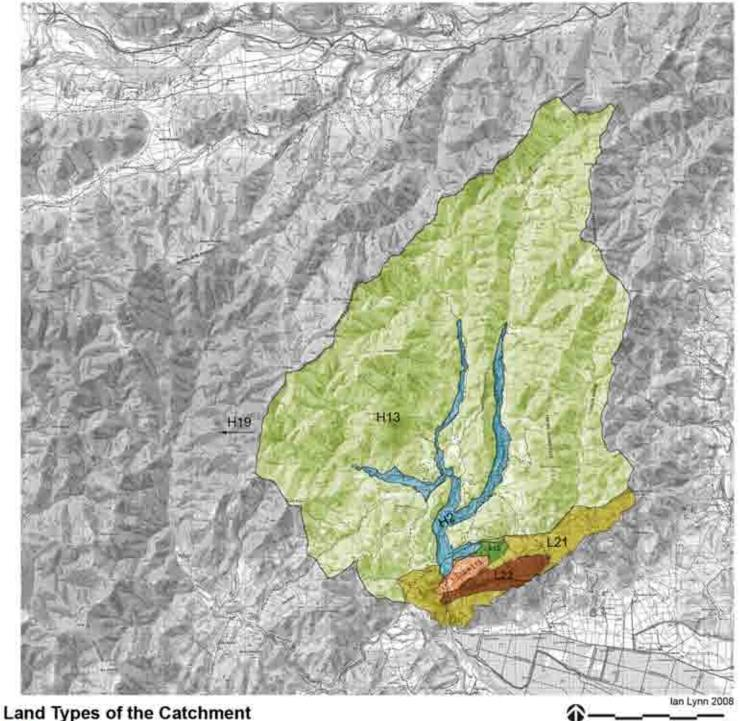


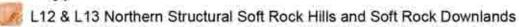
Definate fault Approximate fault

(Environment Canterbury, Ref PL5C/0021)

	Canterbury Landscape Types	Cariter bury Land Types L2 Lower plains L4 Plains-recent floodplains and low terraces L1 Plains-coastal fringe L5 Raised coastal plains L24 Inland plains and major valleys L11 Northern loess mantled sof rock hills and downs L12 Northern structural soft rock hills L13 Northern soft rock hills and downs L21 Northern hard rock hills H5 Small intermontane basins and valleys H1 Major river, valley fill H2 Glacial and fluvial valley floor H7 Isolated mountain H13 Northern subhumid to humid mountain range H19 Northern main divide and	Hurunui Landscape Types	Mandamus Catchment Land Types
		L2 Lower plains		
			1 Plains	
	A Low altitude Plains	L1 Plains-coastal fringe		
		L5 Raised coastal plains	2 Coastal plains	
			3 Inland basin floor	
Low Land		L11 Northern loess mantled soft rock hills and downs		
			4 Soft rock downlands	L12 Northern soft rock downlands
	C Foothills and downlands	L13 Northern soft rock hills and downs		L13 Northern structural soft rock hills
		L21 Northern hard rock hills	5 Hard rock hills	L21 Hard rock hills
			6 Coastal hills	L23 Igneous hill country
			7 Hanmer basin floor	
		H1 Major river, valley fill		
	I Intermontane ranges and basins		8 Major river valleys	H2 Major river valley
		H7 Isolated mountain		
High Country			9 Mountain ranges	H13 Mountain ranges
	J High rainfall divide	H19 Northern main divide and associated ranges	10 Main divide	

Regional Land Types: The Nature of the Mandamus Lands





- L12 Soft Rock Downlands
- L21 Hard Rock Hills
- L23 Igneous Hills
- H2 Major River Valleys
- H13 Northern Subhumid to Humid Mountain Ranges

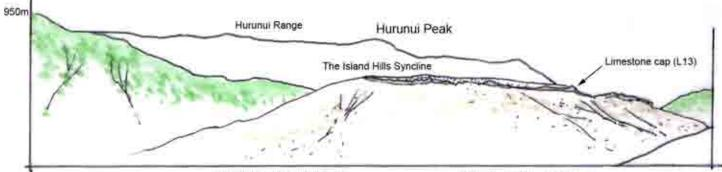
NORTHERN SOFT ROCK DOWNLANDS

LAND TYPE L12

Smooth, rounded hills and downlands on Tertiary rocks. Landscapes underlain by soft Cretaceous/Tertiary rocks. Rolling to strongly rolling, to moderately steep smooth rounded slopes with minor soil slip erosion and few rock outcrops. Marine fossils including sharks teeth frequently present in the Cretaceous/Tertiary sandstones underlying the limestone.



The Dove River indicates the legal boundary between Glens of Tekoa and Island Hills. Island Hills buildings in foreground.



Soft rock erosional hill slopes (mudstones, sandstones, conglomerates)

Soft rock structural landforms

landform component	geological formation	elevation	remnant native vegetation	present land use	agronomic potential	potential land use	potential impacts
soft rock missional hill slopes	Cristaceous: Techany sandstones, inudstones, conglomerato, imastorinis, una tuff	400-800	matagooii, wowtra matagooii, wowtra mainaka and broade aved store	servizitenzive graving, feed cropping, scatiand	ilwemediam	lead cropping, exotic feed cropping, exotic forestry	Among, tracking, words: Innest, rancease in tursock and scrub
aruchare aruchare Igosfformi eg.coestare	Costacopoli-Termany Interdonen, policereoup elandstories and mudstories	400-800	nullagoun, kowna broadleaved sondi	somi misimive grazing, scentiarid	low to medium	semi-otensive gracing ecolo forestry	Nerechtig, traicieng, exceptio Nerect, de creatie in factorio- and acrua
hand rock erosional fulfecopes	Tonesse Group Sandstones and Allistones	400-600	hussoik grassland, siduh, matageun, soveral, manuna, and broadlawed sonub.	extension gravity, scutiand	low-pediam	servilitéessive grazing .	Nincing, tracking, woolic forest, declasse in tussook and scrub

NORTHERN STRUCTURAL SOFT ROCK HILLS

LAND TYPE L13

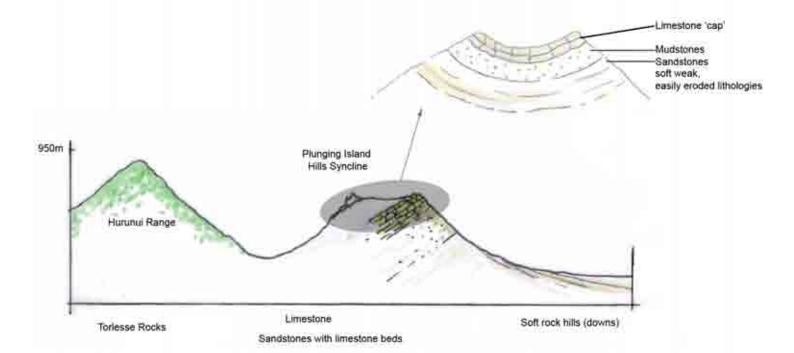
Structurally controlled landscape underlain by Cretaceous/Tertiary rocks. Erosion resistant rock types form strong structural components of the landscape, e.g. limestone or volcanic lava cored ridgelines, protecting weaker more readily eroded mudstone and sandstone lithologies.



Limestone 'cap' which forms a rim around the syncline seen in the background



Limestone 'cap'



landform component	geological formation	elevation	remnant native vegetation	present land use	agronomic potential	potential land use	potential impacts
Structural lost rock landterm eq. cuesta's acid frequencies	Cinteseuse Technicy Imatteries caroswoot sandsteres (greess locks and volkamogenic sademotts	400-880	Biley 14503 grassland Brock matagoun	entation pating entations	low to medium	sensi alabamaye geograpi. evola terketta	tenceng, traciong, exote: forest, deceases it bussick and conub-
hang rock anstrona hitstopes	Todesse Group and Bones and Bithdones	400-600	Enort tumbook gresstend. schut, mategouw,	extensive grocitig. armittanin	isw-midum	neur nggupne žreturž	fancerig, tracking, evolut invent, decrease in bitmos and const

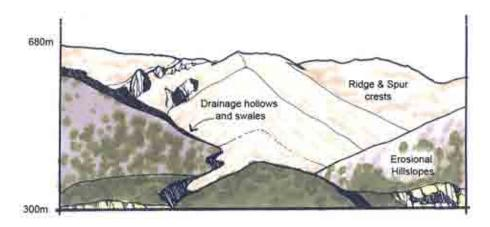
HARD ROCK HILLS

LAND TYPE L21

Strongly rolling to steep moderately dissected, stable, low elevation Torlesse hard rock hill country with rock outcrops on ridges and spurs, also some minor erosion scree. Lower slopes are predominantly oversown and top dressed with a high scrub component, matagouri and manuka, mixed native scrub in gullies and minor remnant native forest. Upper slopes are mostly undeveloped 'native' pasture with scrub. Shallow, stony, droughty soils with extensive grazing.



Korari Downs and Glens of Tekoa flats and the Hurunui Range to the true left of the Dove River



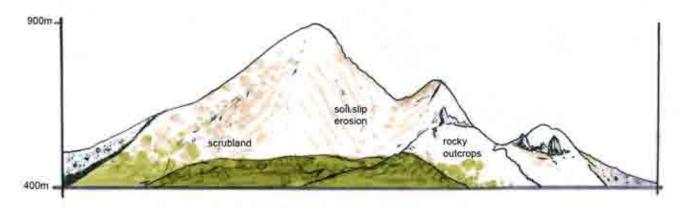
landform component	geological formation	elevation	remnant native vegetation	present land use	agronomic potential	potential land use	potential impacts
hard rock erosional hill slopes	Torlesse Group sandstones and sitistonee	200-1400	tussock grassland with matagoun, manuka, kanaka, kowital and broadleaved soruh, beech and mored podocarp forest	semi intensive to extensive grazing, exotic forestry, reverted scrubtand, conservation land, reserves	anedium.	semi intensive grazing, exotic forestry <1200m, reserves, recreation	increase in exotic pasture, tencing, tracking, scrub and exotic forestry, decrease in tussock, recreation imports
ridge and spue yummits and creats	Tocksse Group sandstones and allistones	300-1400	tursock gressland with mittegour, menuka, kanuka, kownai witt broadleaved scruty, beech and mixed podocarp forest	extensive grazing exotic forestry revented scrubtand, conservation tand, reserves	low to medium	semi intensive grazing, exotic forestry <1200m, reserves, recreation	increase in exotic pailure, fencing, tracking, scrub and exotic forestry, decrease in fussion, increation impacts
drainage NoNows and swales	Toriesse Group sandstoney and siltatonea	305-1400	tussock grassiand with matagoun, manuka, kanuka, kowhai and broadleaved schub- beech and mixed podocarp forest	extensive grazing, exotic extensive grazing, exotic forestry, reverted actubland, conservation land, reserves.	- medium -	serve intensive grazing exotic forestry <1200m, reserves, veccesition	increase in exotic pasture, fecong, hiscking, scrub and exotic forestry, decrease in fuseock, recreation impacts

IGNEOUS HILL COUNTRY

Igneous hard rock hill country, rolling to steep moderately dissected, stable, low elevation terrain with rock outcrops and minor sheet and soil and sip erosion. Vegetation is predominantly short tussock grassland, scrub with farmland pasture dominates.



Glencoe Valley

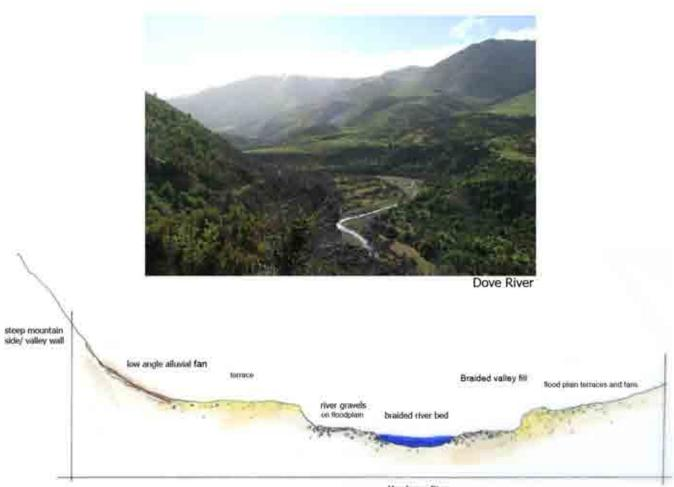


landform component	geological formation	elevation	remnant native vegetation	present land use	agronomic potential	potential land use	potential impacts
hantrock arososal suipea	MEMpery volcation, Round, Top Andepter	+00-1000	with matagour, manuler with matagour, manuler lists and troadieved strute, mixed podecep and beast forest	and externice priming, exotic forestry, receives	metham	pramity, exote: pramity, exote: turesby, servedion	ferreine in evolut ballure ferreing histering, exclu- ferreing, exclusion forces and scrut- rected on thouses
istat bra addri Bra zhmine Istanii	Mt Misery Voltanses, Round Telp Andoistes	400-4008	abort tosseck gransland with watagouic manufus, kanuka and htoddisavaid minuto, minut podocarp and beech forest	and extensive grazing, excitic forectry, videences	mellim ti tee	Graning, excels graning, excels foreidry, re-treation	Increase in exotic particle tencing, tracking, exotic Needby, docrease in fulloops and actual, recreation impacts

MAJOR RIVER VALLEYS

LAND TYPE H2

Fluvial valley floor landforms, low angle gentle valleys with braided, active riverbeds, fringing marginal terraces and fans. Eg; Mandamus, Glencoe and Dove River valleys.



Mandomus River

landform component	geological formation	elevation	remnant native vegetation	present land use	agronomic potential	potential land use	potential impacts
braided valley fill	Pleistocene/ Holocone fuvial deposts	380-1000	Recutia cushion felds, mots fussock gravels	edensive opportunist grazing	-town	extensive opportunnit grazing	largely a matural amvironment, exoto river control trees.
velley foor seamp	Preistocenel Holocene tuviai swamp deposits	300,900	hedge, turt reed and rustifands, red tusseck and raupo	axtestave grating	low	extensive grazing	weband vegetation modified by graping
foodpten terraces	Pierstocene/ Hotocene fluwe deposite	300-900	short tussock and metagourt scrub	extensive and Utbecsive grazing	high	rdensive grazing, feed propping, exotic forestry	increase in exotic pasture, writed outwation, decrease in scrub, ferrong
tarış	Planstoceme/Hid (icome 5Ux18) deposits	305-900	short fuecock and matagolari serub, mots tussocia, gravet fields	oxtensive grazing	TaigPy	intenative grazing, teed orobping, exotic facestry	increase in exotic pasture, simited cutivation, decrease in scrub, fencing

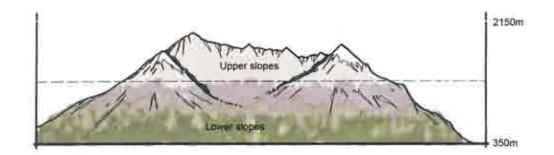
MOUNTAIN RANGES

LAND TYPE H13

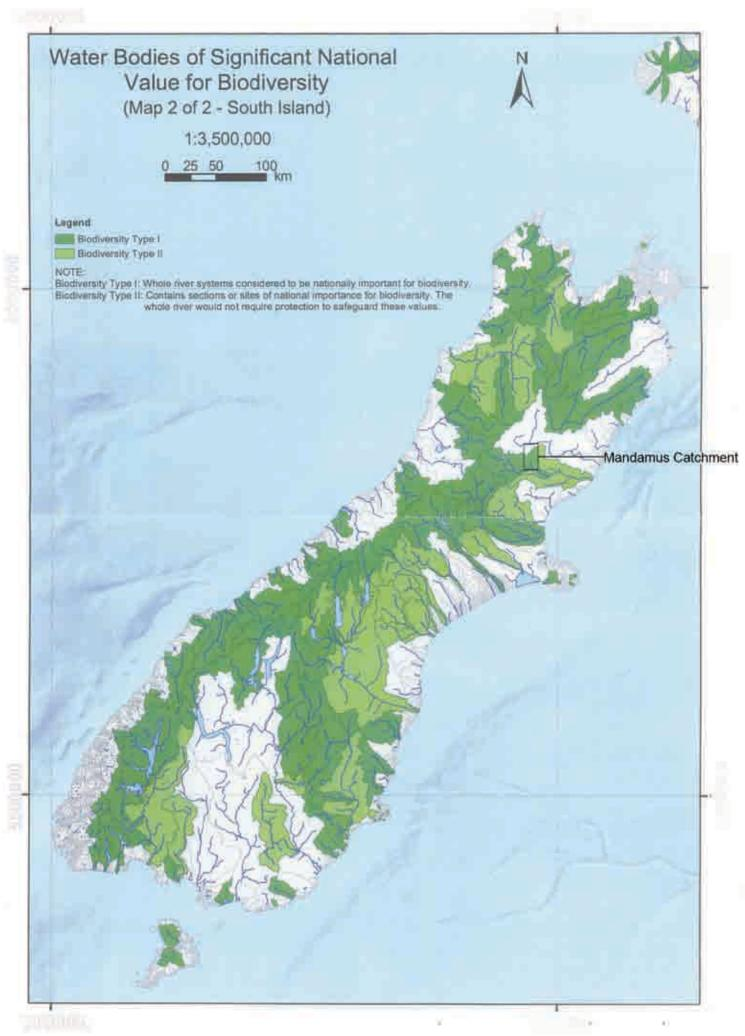
Steep to very steep, dissected, subhumid to humid mountain range with narrow rounded ridges, bedrock outcrops and extensive scree especially at higher elevation. Snow tussock, alpine, subalpine and rockfield vegetation occur on the upper slopes with short tussock grassland, matagouri and manuka scrubland with remnant beech forest on the lower slopes. Eg: The Organ Range and Tekoa Range



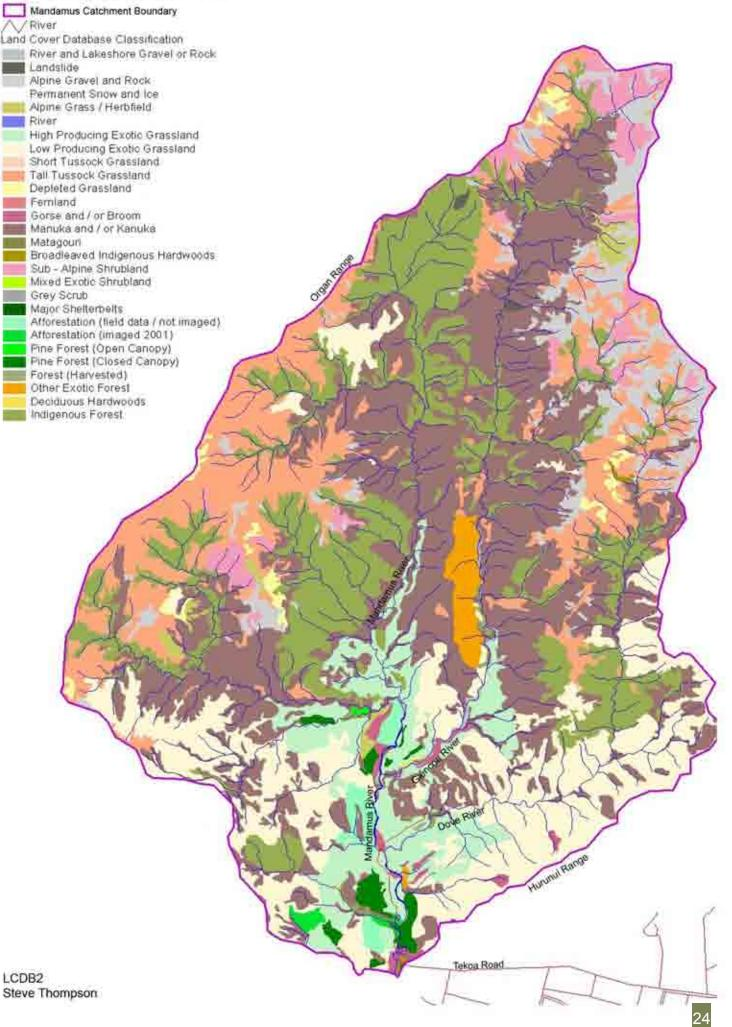
Big Organ and Little Organ in the Upper Mandamus Catchment



landform	geological formation	elevation	remnant native vegetation	present land use	agronomic potential	potential land use	potential impacts
upper mountain socres, summit and ordpare (+1200m)	Totesse Smup Landalunes and silictness	1200-2150	snow and utpine tussick, grassianid and herbiteka, subappine and apma corub, Mitheld and Jome vegetation	veorendron conservation kand ammed word aremail grazing	very line 55 rid	isosservation land. reunhalice, "wild" envirue greating	increation imparts, tracking, buildings, fow lines with
(-1200m)	Tonesse Group jedidstones, sitistones jedi (veluarum	150-1200	short and show baccock groupsland with matagoon, rearbing synchra, broadleaved and scool/bine scool, hereby and beach toold	exotic toredry xouiservation wind anomation	-low	extensive graphing, exotic toreatity, proceeding land, muscaliton	Processes in scrub ower with reduced grading pressure. Automy tracks, eachr trees, recallation impedit.
Innor velicy loop and oobjuid side lispell	atuwum, collumum from Todexee Geopp eandstones and sittatones	350-1000.	short and anow tussoes greatered with matagours, monulasismussis, broadleaver, red tussock and wellighta, beach break	externive gradity, conservation fund, remember:	- Imadium to Keel ,	autric rithonervie gradony, accilic for eatry	instrummt in exotic species Temorig: aftelder frees, exotic Aaroot



Mandamus Catchment



Flora

The landscape has a diverse range of flora and fauna, from alpine to sub-alpine, mountain beech forests, kanuka and broom scrublands and grasslands. The Catchment would once have contained an extensive area of montane beech forests, alpine grasslands and herbfields. Presently the ecosystem is severely depleted in the south of the Catchment and lower valley floors due to landuse. There are still alpine communities present above 1200m asl, plant communities in the area have been modified by fire and grazing which has occurred over time. In the lower slopes of the mountain ranges there is still remnant beech along with regenerating beech and under-storey species. The valley floors and lower slopes are infested with broom, kanuka and gorse. Douglas Fir and wilding pines are very visible in the Catchment, Douglas Fir was planted as a forestry trial but is now a potential wilding threat.

In the Hurunui District Plan areas are noted as being potentially significant natural areas. Awatui Bush on the Hurunui Range is an area of montane mixed beech forest and is potentially significant. Significant natural areas are highlighted in Coal Creek Bush, Gills Bush and Home Bush (Map p.7), The Mandamus Preservation Reserve to the west of the Mandamus River is an area under The Queen Elizabeth National Trust II.

Beech forest

There are some extensive areas of beech forest in the head of the Mandamus River within the H13 mountain range land type, also along the western flank of the Organ Range and within the Mandamus Preservation Reserve. Some of this forest is intact and is representative of the original forests in the area. Beech forest remnants are found in the Glencoe and Dove catchments of the L21 hard rock hills and L23 igneous hill country land types. A wide range of species both common and rare are found within these beautiful forests including red, silver and mountain beech, coprosma, totara, mountain ribbon wood, lancewood, kanuka, three-finger mosses and prickly shield fern.

Kanuka shrubland

These occupy extensive areas of mid-altitude country within the H13 mountain range land type. They are important areas for regenerating beech forests. Kanuka is a nurse crop, the beech establishes underneath and outgrows the kanuka. Kanuka is also often seen competing with the gorse and broom in the lower areas which once would have supported forest.

Mixed riparian shrublands

These mixed shrublands are formed along many of the gullies and particularly in the upper reaches of the rivers within the H2 river valley land type. Beech forests and kanuka scrubland along with fuchsia, native broom and mountain wineberry form these diverse mixed shrublands. Where grazing occurs at lower altitudes this riparian shrubland is lost and replaced by pasture with broom and gorse.

Pasture

There are areas of extensive pasture which are grazed. The vegetation on these areas are dotted with matagouri and regenerating kanuka. Exotic weed species dominate in the open conditions, these areas occur in the lower H13 mountain range, L21 hard rock hill, L23 igneous hill country land types

(Harding M. No.98/107 1998) La Grippe 1645m Clay Knob 1231m Spider Web 1673m



Mt Skedaddle and the Big and Little Organ, with the head of the Mandamus River visible weaving through the kanuka and beech

Skedaddle 1704m





High-mid altitude tussock grasslands

These are present on the gentler mountain slopes and on slopes of the upper Dove and lower Glencoe valleys. The tussock grasslands, are often colonized by shrubby species, and are often severly browsed by sheep and reduced to stumps. The grasslands merge with open rock, scree or herbfields.

Snow-bank

This is a plant community which is confined to a sheltered depression on high altitude ridges on the Organ and Tekoa Ranges. Often seen in these areas is cotton daisy, snow and blue tussock, and mosses

Rock bluff and scree

Many steep slopes and high altitude areas are dominated by open rock and scree. Sparse and scattered plant communities are found in these areas which are typical of the North Canterbury mountain ranges (Harding.M. No.98/107 1998).





Presence of rare plants, Swainsona novae-zelandie and Helichrysum intermedium var. acutum in high-altitude plant communities on the Tekoa Range. In alpine plant communities Raoulia bryoides is also seen and is at its southern limit, and Raoulia eximia near its northern limit. Hebe rupicola is also seen in stream side shrublands at its southern limit.



lebe venustula



Cyathodes colensoi



Gaultheria anlicoda snowberry



Aseroe rubra-stinkhom



Senecio bellidioides



Wahlenbergia albomarginata



Pterostylis montana-orchid



Celmisia spectabilis-cotton daisy

Pests

In the valley floors and lower parts of the Catchment there are significant areas of plant pests, where varying land management systems are demonstrated. Extensive areas are dominated by broom and gorse on both Glens of Tekoa and Summerdale properties. Both broom and gorse are diligently sprayed by Island Hills, controlling the weeds as they come over the boundary fence. Broom (Cytisus scoparius) and gorse (Ulex europaeus) are major threats as they repress the establishment of other species, particularly species shorter than the canopy cover. Douglas Fir plantation on land owned by the Syndicate on the Little Island Hills east of the Glencoe River is a major threat. It was planted as an experiment by the NZ Forest Service in the late 1960's to find new ways to prevent the need for pruning timber trees. It was sold by the government and is now privately owned. Douglas Fir is particularly invasive as the seedlings thrive in shade and can be seen invading established patches of native vegetation including beech forest. Also in these areas of Douglas fir are Pinus nigra, and Pinus contorta which were interplanted by the NZ Forest Service between the rows of Douglas Fir. (Harding.M. No.98/107 1998)

Red deer were hunted and captured on the property by helicopters in the 1960-1980's. Red deer are hunted by recreational hunters all year round. They are a pest and commonly seen in the bush and forested areas. Wild pigs, weasels, stoats, wild cats and ferrets are also common in the area. Possums are found in forested and open areas.





These photos show extensive gorse, douglas fir and broom in

the valleys

Glencoe Valley in the lower and middle catchment



The confluence of the Silver Brook and Mandamus River.





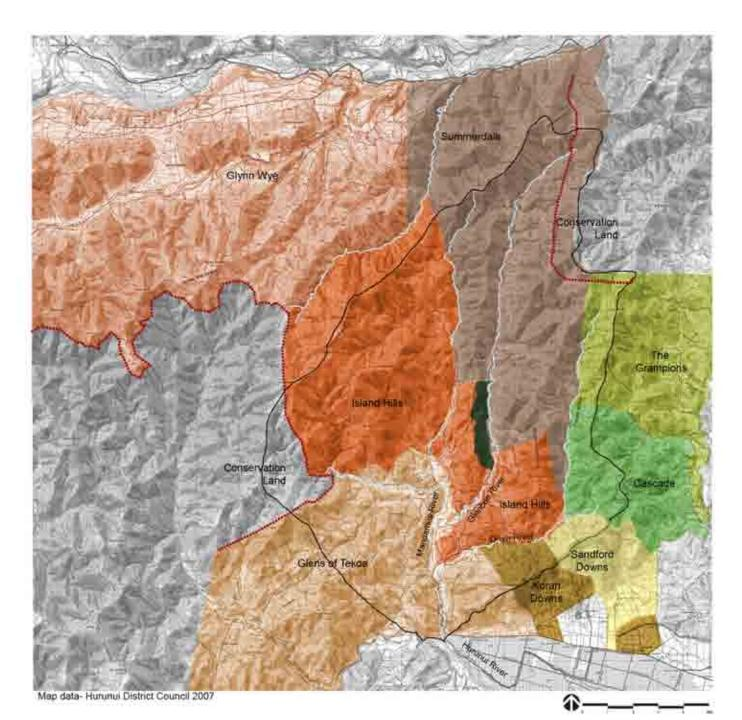
Fauna

A survey of fauna has not been undertaken, however species were observed on a trip to the area and from other reports. The following species have been observed: paradise duck, kea, black fronted tern, banded dotterill, kereru, oyster catchers, yellow-breasted tit, fantail, bellbird, falcon, silvereye, pipit, tomtit, brown creeper, rifleman, tui, and kakariki. Introduced observed birds included magpie, mallard duck, skylark, redpoll goldfinch and chaffinch. (Harding.M. No.98/107 1998)

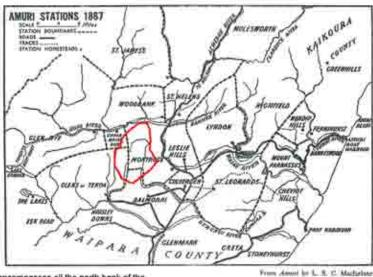
Pest control is carried out on the Island Hills Station against possums, cats, ferrets and pigs. It has been noted by landowners that bird numbers have increased as a result of the strict pest control on Island Hills.

Island Hills farm halfbreed sheep (English Leicester and Merino) and Glens of Tekoa farm Merino sheep. Cattle (Hereford and Angus) are also farmed. A few llamas are kept on the Island Hills Station and horses for mustering.

Salmon and trout have been found in the rivers since the 1890's.







Note: The Giens of Tekoa encompasses all the north bank of the Hurunui River up to Lake Summer and the Island Hills block which was still part of Giens of Tekoa. From Jewel In L. B. C. Madalate Historic map of the Amuri Station in 1867. (McRae,S Glens of Tekoa, 1968)

Settlement of the Mandamus Catchment

William Heaphy was in 1844 employed in Otago as a surveyors assistant. On being recalled to Wellington he decided to walk overland to Nelson while the rest of the party went by ship to Wellington. It is understood that he used the Mandamus River as part of his route between the Hurunui and Waiau River. Very bruised and battered from a serious fall above the Waiau River, he gave up his overland walk. On the Waiau River he built and rafted on a 'mogi' (mokihi) made of flax and claddy sticks and managed to reach the coast near Motunau Island. He almost drowned, exhausted bodily and having run out of provisions he lay down to die with his chart and note book visible beside him. Pinning a note to his chest he was suprised to wake up alive and after resting he wearily returned to the Deans at Riccarton. (Gardner. W.J. *The Amuri: A County History*.1983)

The original settlers of Glens of Tekoa, or Mandamus as it was first known, came from Scotland. In 1842 George McRae sailed with his family bound for the Nelson settlement. His brother William McRae decided to join George and later in 1849 sailed with his family to Nelson. Upon arrival in New Zealand he bought land in Richmond not far from Nelson (McRae.S. *The Glens of Tekoa* 1968).

On 13 December 1856 in Nelson, William Morrison applied for a sheeprun of his own. The key part of it was the tussock grazing land now included in the Glens of Tekoa and Island Hills Stations. But the Hurunui Run never came into William Morrisons hands at all. He forfeited his claim when he failed to deposit a survey plan within the time required. The Commissioner then declared the run open for new applications (Locke. E. *Discovering the Morrisons*.1976).

Christopher Edward Dampier had arrived in New Zealand on 8 November 1850. In 1857 he applied for a run between the North and South Branches of the Hurunui. A dispute between Dampier and the Commissioner of Crown Lands, Alfred Domett, ran from 1857-1863. Dampier had taken his case to the Supreme Court in Wellington and had been granted a writ of Mandamus against the Commissioner (Stay of Proceedings). Domett was able to prove to the Court that Dampier had not described his land correctly, and thus had to forfeit it (Gardner W.J. 1983).

William McRae along with his two sons, Roderick and George, had done an exploratory trip the length of the Mandamus River in 1856, approaching the Mandamus Catchment at its source from the Waiau River end. William McRae applied for the run on 8 June 1858 and was granted it on 14 November 1858. William McRae stocked his land by bringing sheep from Nelson, bringing them across the Amuri plains to the junction of the Mandamus River and Hurunui River and then up the Mandamus Gorge. The run was first called Mandamus, afterwards it became known as Glens of Tekoa as the tributaries of the Mandamus River drain Mt Tekoa. The Tekoa run was bounded by the Hurunui River and reached as far as Lake Sumner. The River became named the "Mandamus" after that bitter legal case.

Dampier, after losing his case for the run at Glens of Tekoa, had ridden via Lake Sumner and Lake Marion into the Hurunui River South Branch and took up land which is now known as Esk Head. Even though Dampier lost the claim all was repaired when in 1900 there was a double marriage between the McRae and Dampier families. (Gardner W.J. 1983)





Journey looking for land undertaken by William McRae and his two sons in 1856, Midline 5 Jone for Good 1985

The Glens of Tekoa run was originally known as Mandamus. A free translation from the Maori would be the Glens of the Happy.

Glens of Tekoa

William McRae's run was originally known as Mandamus but by 1864 it was established as the Glens of Tekoa Station. William McRae spent his time both on this run and another property in Richmond, near Nelson, where they had first settled (Gardner W.J. 1983).

The first house was built in Home Gully near the Blue Rock and Silver Brook Streams, this was occupied for 2 years before the sod homestead was built.

William McRae along with his sons George Wilsden and Roderick built the second house of sod in 1859. It is a registered historic building with Historic Places Trust. The third homestead built in 1865 which is still lived in today, is also a registered historic building. In William McRae's diary which is lodged in the Canterbury Museum, is written on the 31st August 1865 "New house, had a fine day to move all things".

After their father's death in 1868, George. W. McRae and Roderick shared the run for seven years before George became the sole owner. (Gardner W.J. 1983).

In 1900 William Wilsden McRae married Mary Dampier Crossley a granddaughter of Christopher Dampier. In 1910 W. W. McRae went to live at Waituna Waikari leaving the management between 1910-1920 to Jack Bunting. Roy McRae a son of Roderick McRae managed from 1920 to 1930. Then from 1930 onwards William Dampier (Bill) McRae, William Wilson's son managed Tekoa on behalf of the McRae family.

In 1911 the Island Hills block was split off from the Glens of Tekoa by William McRae's son Budge (George. R. McRae) as his share of the McRae estate.

Glens of Tekoa purchased the Balmoral Block in 1911 when the Balmoral Estate was split up. This was a great asset to the station providing readily available paddocks near the central buildings.

In 1938 the upper Glenrae River and all the Jollie Brook catchments up to Mt Longfellow and Lake Sumner were retired from the Glens of Tekoa lease. (Gardner W.J. 1983 and McRae.S. 1968)

Station diaries have been kept at both Glens of Tekoa and Island Hills and between them there is an almost continuous record documenting the station's histories, from 1863 to the present day.



The second homestead, Glens of Tekoa Built in 1859 from sod. The first was built up Home Gully.



A tea party in 1890 by the third homestead built in 1865.



Looking over the Tekoa farm buildings towards the Syncline. Old shepherds sod cottage in foreground.



Blessing the Ambulance at the St Johns Ambulance Garden Party held at Glens of Tekoa. 1993



"...over behind Dick's hut is the Glens of Tekoa cattle and sheep station. The two prettiest stations in New Zealand to my mind are the Glens of Tekoa and Shand's place, Island Hills."

(A Sock in my Stew Dick Morris, Robin, S. Patterson 1991)

Island Hills

The Island Hills Station was originally part of the Glens of Tekoa Station until in 1911 Budge, (George) R. McRae, brought the 18,225 acres from the rest of the family. On the 15th of April 1914 Budge married Miss Kathleen Russell who was the daughter of John Russell who lived at the Lakes Station, Lake Sumner (his sister Sarah (Mrs O'Connell) lived at Mt Grey Station) (G.R.MacDonald Canterbury Museum). Budge McRae and his wife Kathleen brought up a family of five boys and two girls at the Island Hills Station. The station was sold by Budge McRae to Yeo Tresillian Shand in 1928. His son Arthur Charles Shand farmed Island Hills Station for more than four decades and it still remains in the Shand family.

In 1963 Arthur Shand exchanged with the NZ Forest Service a block of Island Hills high country land for 500 acres alongside the Hurunui River. The purchase of this piece of land provided Island Hills with winter country safe from the snow. The block was known as the Joseph or Forestry Block, it is where the railway line crossed the north bank of the Hurunui River.

On the 8 June 1877 William Blyth spent 27 days building the brick core of the Island Hills homestead. (Tekoa Diary and 1877 Account Book). It was made out of bricks baked in a kiln which is still existing and used clay out of a bank at the Glens of Tekoa.

The Tekoa Account Book (1886-1887) records that Stanley Fowler commenced as head shepherd in 1886 with a salary of 80 pounds per year to be found in flour and mutton only. The 1890-91 Account Book states that Stanley Fowler received a rise as head shepherd in the cottage with firewood also provided. Stanley Fowler's father Walter Longhey 1830-1919 between 1866 and 1892 held the remote run Stanley Vale which lies beyond St James Station behind Hamner Springs. To this remote outpost, to which he was 'obliged to pack everything' on packhorses, he took his family. This poor run with minimal resources required the resourcefulness and skills demonstrated by the Fowler family. Stanley Fowlers' brother William broke his leg at remote Stanley Vale (with its homestead on the shores of Lake Guyon). Reaching a doctor involved travel by horse both ways so Fowler used a fencing standard as a splint and his leg set crooked. 'No good for walking but alright for riding.' The Fowler family were made of stern material.

Angus McLeod followed Stanley Fowler as head shepherd at the Island Hills Cottage. The Tekoa Account Book 1890-91 records Angus McLeod commenced in 1891 at 80 pounds per year as head shepherd to be found in cottage with firewood, flour and mutton.

In 1911 Budge McRae built and added the wooden part of the 5 bedroom homestead to the brick core and a year later also built the woolshed and stables. The oak tree in front of the homestead marks the spot where two children of the head shepherd Angus McLeod were buried.

The Glencoe River was originally named the George River and had its name changed after Edgar Jones of Summerdale agreed with his neighbouring runholders to slaughter his whole mob of six thousand sheep after ten scab infected sheep infiltrated Jones' mob. These were brutal efforts to eradicate scab sheep mite from the Amuri County. Some sheep were slaughted into the Waiau River, and some into the then named George River which ran red all the way to the Hurunui River. This reminded the McRaes of a similar slaughter in the Glencoe Glen, Scotland. Scab was eventually eradicated from New Zealand (Maps in Canterbury Museum).

The homestead lies at 400m asl with the mountains at the back rising to 1704m asl. Island Hills is divided by rivers, the Dove, Glencoe, Mandamus and Silverbrook and many streams, hence the name Island Hills, an island of hills amongst the rivers.



The two parts of Island Hills homestead, the brick core out to the right and the added wooden section on the left. Photo by Or Brian Mason, 2000



The four-wheeled buggy which Arthur Shand used to bring all his belongings to the Island Hills Station in 1928.



About 1972 a gale force wind lifted the wooden veranda and roof iron exposing the original shingle roof.



Arthur Shand on the Hurunui Range, behind him the ranges to the north-west.



Shand family gathering under the oak tree. 1992



"....As I look out through the little wooden frames across a snow covered lawn towards the graves of Mrs Angus McLeods little children who lie buried beneath a 100 year old Oak, I reflect what this lonely little woman must have endured 100 years ago. The anguished mother must have looked out through exactly the same window saying 'come home my man, our children are sick, come home I need your help so desperately...our little ones are in extreme isolation from medical help.' There was no telephone and two rivers to negotiate in the deep Mandamus Gorge...'

In a letter of reflection written by Arthur Charles Shand 13th June 1996

184.0. William Heaphy (a surveyor) tried to walk from Dunedin to Nelson instead of going by ship. He clambered his way through the Mandamus River catchment to the Walau River. (Gardiner: The Amurit)	1842 George McRae, his wife and family of four boys and five girls left Scottland and sailed on the Mary Anne bound for Nelson	1849 William McRae decided to join his brother in New Zealand along with his family, they sailed aboard the Lady Nugent and arrived at Port Lyttleton before continuing to Nelson where he was reunited with his brother George	In March Isabell Hersus (6th settlement ship) arrived in Lyttleton Harbour with widower John Shand and 2 sons Charles & Thomas J.W. (Shands Cresent in Riocarton was named after John)	B. Writiam McRae and his two sons left Nelson on an exploratory trip to the Mandamus area approaching from the Waiau River and	1858 William Morrison failed to secure the Hummur Run as his own, it included the current Glens of Tekoa and Island Hills Stations	8 14th November William McRae was granted the first freehold section in the Glens Of Tekoa	The next Giens of Tekoa homestead was built from sod by William McRae and his two sons, George Wisden and Rodenck It is still standing and in good condition and is used as a family museum. This was occupied until the brick homestead replaced it as the family home in 1865.	John Rochilord surveyor made the first map of his journey up the Hurunui River and down the Teremakau River. He marked Mt Tekoa (a Maori name) on his map	August 31. Thew house had a fine day to move all things". Quote from William McRae, this was the move by William and his two sons to the present McRae brock homestead. Brocks baked on site in a kiln.	George Wilsden McRae married Mary Moore	Yeo Tresilian Shand is born son of Thomas.J.W. Shand and his wife to be Lucy Hosykyns b. in 1876	The brick core of the present Island Hills Homestead was built in 27 days by bricklayer William Blythe. Bricks were baked at the Tekoa kith from Tekoa clay as a cottage for Glens of Tekoa.	Edgar Jones of the Upper Waiau Run slaughtered his 5000 scab infested sheep, some into the Waiau River and the rest into the Giencoe River (then called the George River) which ran red with blood	Ayers spent 15 days building the dipping boilers and a brick oven for the mens place at Glens of Tekoa	 Stanley Fowler is recorded as commencing as head shepherd at the Island Hills cottage	Two hurs were put up on Giens of Tekoa on the Jollie Brook Stream and Hummur River (Woolshed Hurt)	this Angus McLeod commenced as head shepherd in the brick two room cottage. A lean-to kitchen had been added on to the cottage which is on the Island Hills block	Alice McLeod (Angus McLeod's wife), George.W.McRae, Mary (George's wife) and daughter Sarah voted in the first election that women were allowed to vote. (1893 Electoral Roll & Tekoa diary 1893)	Giens of Tekoa woolshed burnt to the ground and was replaced by the still existing woolshed built by James Stewart & Co	Gill the sheep stealer was caught with his stolen sheep up the Mandamus River. More than once he'd driven sheep from Sandford Downs through the Mandamus Catchment to the West Coast to sell.	
One day we came round the shingly face of a mountain	Tekoa, our maps have told us And there before us tuy the glens of home.			The second se			The second Glens of Teloos Homestead 1859			「「「「「「」」		Crossing the Mandamus to get mail about 1890			The second secon	Mr Editor lones at St Leonards the first car in the district			The fair and	1891	Communication of Mandamure Discon Communication

William Wilsden McRae married Mary Dampier Crossley at Amberley and they lived until 1910 at Glens of Tekoa	Arthur Shand was born in November, a year later in November 1905 Olga Buscke was born (Gisborne).	William Wilsden McRae and his family left Glens of Tekoa to live at his write Mary's property, Waltuna, Walkan	Jack Bunting managed Glens of Tekoa	The Island Hills block was split off from the Giens of Tekoa Station when Budge McRae, grandson of William McRae purchased the block from the rest of the family a total of 18, 225 acres	Wooden section of the Island Hills Homestead was added on to the original brick core.	Shona McFarlane born, she married William Dampier McRae, their children Robyne, William and Katrine	Island Hills Station sold to Yeo Tresilian Shand 'His son A.C Shand came up from North Otago to manage Island Hills.	Roy McRae, a son of Roderick McRae, managed Giens of Tekoa	Valley Camp Hut built on the Organ Stream for mustering, Island Hitls	Arthur Shand climbed Mt Cook	Bush Hut was built from red beech logs on Island Hills Station	First bridge built below the Glens of Tekoa on the lower Mandamus River. For the first time there was car access inside the Mandamus River Gorge. This eliminated all niver crossings to get to Tekoa Homestead	Removal of the tin shed which had been vital in the early days of Tekoa (before a bridge). It was used for storing and keeping delivered goods dry outside the gorge and was no longer needed.	Bill McRae managed Glens of Tekoa except for the war years 1940-44 when he served in the Pacific	Amuri County had a small population and no vet so Dr William Guildford Todd, a Rotherham based medical doctor, received from England and administered at Island Hills the first distemper vaccine brought into NZ. Distemper virus swept through dogs and killed many. The vaccine administered on Arthur Shand's mitiative was the first step in controlling this scourge.	World War II started, and ended in 1945	The upper Gienrae River and the Jollie Brook catchments up to Mt Longfellow & Lake Summer were retired from the Giens of Teins I asse	Arthur Charles Shand married Olga Marie Buscke in July.	World War II, Edwyn, brother of A.C.Shand, was killed at Ruweisat Bridge. He had served under Captain Charles Upham	Lesley, Diana and Edwyn Shand born. In the 1940's-50's Olga Shand was supervisor for the Correspondence School, schooling her children for their primary education	William (Bill) Dampier McRae married Shona MacFartane of Kaiwara	Robyne Mary McRae born
1990	1904	then	1910-	1161	1911	1925	1928	0081-00EL	8751	1930	ZXIII.	1932	1932	1930	1036-39	6651	10201	1940	1	1940 s	1946	1947
ALCHART AND		and T and the	Letterant Edwyn Shand kiled in John Heurth kiled in John on the 29.6.1342. John like	content to Jury take under Captain Charles Upharm Island Hills					Ken	toovers who were the human sharp guided Hermilage Years) by Mick Bowle	The first of the second s	The cover of the Bush	and the set of finds on	has been seen a parent by the Balant	all by a Remarkon film filment	channes on the based for the benefitances the much of our Alson and the Manuel Albation				Georgy and Beau McRae.	Arthur and Diana Strand meeting: (movith Rothore M-Rae	

Shona McRae educated her children by correspondence for part of their primary education	William Walter Dampier (Beau) McRae born	Second road bridge built by the engineering students of Canterbury University gave access to the Island Hills Homestead. It was designed by Arthur Lush and opened by Charles Upham, V.C and Bar. The garage on the Christohurch side of the Mandanus River was moved 1 1/2km up to Island Hills Homestead.	Island Hills started receiving main gnd electricty	Yeo Tressilian Shand died - 'an old world gentleman'	Lucy Florence Shand died, write of Yeo.T. Shand	Katrine Mary (Katy) McRae born	A 1500 acre block of Island Hills land was sold to the New Zealand Forest Service in exchange for a 500 acre plus block of land further down the Hurunui River. This provided Island Hills with country safe from snow	William (Bill) Dampier McRae died	Ray Marshall managed Giens of Tekoa	1968-1972: Island Hills Station horse treks began run by Lesley Shand and known as the Island Hills Safans.	Edwyn Arthur Shand married Janet Green, their children are Nicola, Caroline and Daniel. They moved into the married couples cottage at Island Hills, adding to it over the years	William Dampier (Beau) married Georgie Mannering. They have three children Lucy, Alice and Sarah	A two bedroom house was built at Glens of Tekoa and widow Shona moved into this after Beau and Georgie were mamed	Alan John Shand's share in Island Hils was transferred to Edwyn Arthur D.T.Shand	Beau (William Dampier) McRae took over the management of Glens of Tekoa. He is the great, great grandson of the first settler William McRae	Edwyn A.D.T. Shand climbed Mt Cook, and also Mt Tasman	Shona Mary McRae dies	Olga Shand died at Island Hills aged 91 years	Arthur Charles Shand died aged 94	Nicola Shand mamed Andrew Gardher at Island Hills	Island Hills Station Lanited is formed by Edwyn Shand	Lucy McRae manied at Glens of Tekoa	Daniel Shand marries Mandy (nee Sullivan)	Hummui High Country Walking Track opened, run by Daniel and Mandy Shand	Beau McRae is President of Amun Agnounture and Pastoral Show, Rotherham	Alice McRae married at Glens of Tekca	Edwyn Arthur D. T. Shand is President of Amuri Agriculture and Pastoral Show, Rotherham.	Daniel and Mandy Shands first child born, Amalyra
1950's	15	1952	1953	1929	1995	Tible	1965	8004	(1991-1992)	1968	1970	17284	N.	1974	1914 1914	19504	1994	1998	1999	2000	2000	2002	2003	2003	i i i i i i i i i i i i i i i i i i i	Sur.	900Z	2007
	the second s	A A A		The second second	A A A	Men		- ALLE	Arthur Charles Shand leading Peter, shephending 1970							1971 (Photo: Gladys Goodall) Katy's wedding.			and the second se			And a state of the			Old Valley Camp with Tourble waition original	.0791		

Historic buildings and places

From the Inventory of Historic Places on North Canterbury High Country Runs. Compiled by J.Kearvell for Historic Resources Unit, Department of Conservation

The second Glens of Tekoa Homestead

Built in 1859 by William, George and Roderick McRae. It is the oldest surviving example of the homes erected by the first settlers in this area of North Canterbury. The first homestead was built on arrival at Home Gully which runs into the Silver Brook in 1858. The second homestead, in style and construction is typical of the houses early pioneers were able to build from materials at hand. Wet clay, tusssock and rushes were placed in a hole (which can still be seen) then consolidated into sod by the hooves of a bullock. Handtools moulding the sod for the house. (McRae.S. The *Glens of Tekoa*. 1968). The steeply pitched roof and sheltering verandah were formed with rafters of beech cut from the nearby bush which were then covered with shingles. Broad cob chimneys at each end added stability. Partitions are wattle and daub construction. It is the family interest which has ensured the cottage's survival as a fine reminder of pioneer building and an important link in the history of Amuri. (Historic Places Trust)

The Glens of Tekoa Homestead

The second homestead built in 1865. The bricks were made from clay in a kiln, the remains of which can still be seen near the homestead. The slates were imported from Wales, cedar doors and window-sashes were imported from Scotland, and carted overland by bullocks from Saltwater Creek at the mouth of the Ashley River (Historic Places Trust).

Glens of Tekoa Woolshed

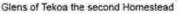
1893 James Stewart and Co built the present woolshed complete with the loading shute for wool for 502 pounds. Earlier that year a disasterous fire had burnt the previous woolshed to the ground. (Account Book 1893-94 and 1893 Glens of Tekoa Diary)

Island Hills Homestead

The Tekoa Diary and 1877 Accounts Book records William Blyth a brick layer (from Chester Street East) spent 27 days building the brick core of the Island Hills Homestead and the roof was shingled. It was made out of brick baked in the Tekoa kiln which is still visible. The clay for the bricks came from a bank at the Glens of Tekoa. Tekoa Account Books 1886-87 & 1890-91 record Stanley Fowler was head shepherd based at the Island Hills brick cottage.

In 1891 Angus McLeod (wife Alice) commenced as head shepherd in the cottage of two rooms and a kitchen. In 1911 the building was added to by George McRae with the wooden extension. In the early 1940's Edwyn Shand, A.C.Shand's brother, built on one more bedroom.







Two plaques in the sod homestead at Glens of Tekoa. The first church service in the Amuri was held, (see bottom plaque)



Glens of Tekoa Homestead. 2000



Glens of Tekoa Homestead



Island Hills Woolshed

Built in 1912 for George McRae when Island Hills Station was broken off from Glens of Tekoa. Weatherboard and corrugated iron materials are painted a red ochre, all the timber is heart rimu and is in good condition.



Mocketts Motors Truck leaving the Island Hills Woolshed 1932

Island Hills Cookhouse

This is a large building 20 metres long built in 1912 for Budge McRae, for shepherds and shearers accommodation. It has four main rooms, a bunkroom, cooks room, kitchen, dining room and a washroom. The connection between all rooms was along an outside veranda, typical of early stations. Heart rimu was again used for the timber work along with a corrugated iron roof. It is well maintained and still used by students, shearers and trampers.



Cook house 2007

Bush Hut

Arthur Shand oversaw the building of mustering huts. The original Valley Camp was built in 1929 beneath the Organs and the Bush Hut was built by the Norwegian Chris Johansen. During the depression the government paid the unemployed to work in the back country. Johansen worked with Arthur Shand to build the Bush Hut for musterers in 1932. It is built in the Scandinavian style of the time made entirely of hand adzed red beech logs which were sniggered into place during the winter of 1931. Moss was used to fill the gaps between the logs and a corrugated iron roof to finish. It is now used by trampers and walkers. The Silver Brook hut was built about 1972.

Island Hills Stables

The stables were built in 1912 for Budge (George) McRae. Corrugated iron roof, and iron clad walls along with heart rimu for the timber work. It is a very good example of a well-designed high country stable. It is a 3 stall stable with two loose box rooms, harness room, chaff room and a place for storing buggys.

Glens of Tekoa Graves

The graves are marked with white painted crosses in a cemetery surrounded by a paling fence, just behind the homestead. The young infants, Roderick John McRae and his cousin Wallace Gordon Moore were buried here, the swollen Mandamus River was too high to transport them out to a consecrated graveyard.

Island Hills grave site

The grave site is under the oak tree at the Island Hills cottage where Head Shepherd of Tekoa, Angus McLeod and his wife Alice lived. In the cottage they brought up their family, two of their children drowned in the river and were buried in the homestead garden with an oak tree placed as a marker. This was because the dangerous Mandamus River was in flood they could not reach a consecrated cemetery. The site is cared for by the Shand family and Arthur Shand fixed a sign to the oak tree, "spare a thought for the head shepherd Angus McLeod and his wife who buried their children here at this outpost".



Barry Smith outside the Bush Hut 1970's



Bush Hut 2007



Looking from the Island Hills Homestead to the Oak tree with the graves beneath. 2000

Summerdale Hut

The eight bunk Summerdale hut was built in the late 1800's. It was probably originally built for the fencers building the Summerdale-Island Hills block boundary. It has also served as a musterers and boundary keepers hut.

Mei Mei Hut

This very old hut in the upper Glencoe River (Summerdale) still stands and was built for musterers and boundary keepers.

Dove Hut

This is the oldest hut (Cascade Hut) in the district built sometime in 1890. This photo was taken in January 1987 and the hut was burnt down one month later. A man named Briggs who was camping out at the Dove Hut drowned in the Dove River in 1922. Sid Holland before he was Prime Minister stayed at this hut.

Bridges

The first bridge to span the Mandamus River was built in 1932 constructed by Williamson & Co. This was an important step in providing better vehicle access to Glens of Tekoa and Island Hills Stations. The second bridge built in 1952 was a suspension bridge. This was designed and built by Arthur Lush and Canterbury University students.



Summerdale Hut in 1952



Mei Mei Hut in the upper Glencoe catchment Arthur Shand with Ada and Sly Grogg waiting patiently about 1978



Dove Hut in 1987

The site of Gills Yards

Gill in 1894 was caught sheep stealing in the area. He would collect a small mob of sheep and take them over to the West Coast where he would sell them before coming back to repeat the operation. All that remains is a rough clearing with a few pieces of wire on the western side of the Hurunui Range. In August 1894 '*Father (George McRae) went to Culverden on the Gills Case*'. In 26 September 1894, Angus McLeod and his brother (Alex) went up the Mandamus to collect Gills sheep and to bring his hut down from the bush. (Tekoa Diary 1894)

Historic buildings and places

Physical connections

For many years Island Hills and Giens of Tekoa Stations were isolated from many necessities because of the two often dangerous river crossings which were needed in order to reach the outside world.

The first lower steel bridge

The gorge of the Mandamus River was very steep, either horse or pony power was used to transport goods over this tricky crossing. In earlier years Roderick John McRae and his cousin Wallace Gordon Moore died and unable to be buried in a consecrated graveyard were instead buried behind the Glens of Tekoa Homestead. Two of Angus McLeods children drowned in the river and were unable to be buried in a consecrated graveyard due to the swollen rivers and inaccessibility. They were buried near Island Hills Homestead with an oak planted to mark the spot.

The McRae families at Glens of Tekoa appeared to have given up hope of getting either of the two bridges built which were needed to provide safe and easy access to the stations. Mr Marmaduke Bethell of Pahau Pastures suggested that they approach Mr George Forbes of Cheviot County who had just been elected Prime Minister.

After subsequent meetings with Mr Forbes questions were asked, the final question directed at Y.T.Shand was "*what relation are you to G.E.T. Shand of the 'Blue Duck' property in Kaikoura?*" He answered, "*he is my brother!*!" "*Well*" replied Mr Forbes, "*I better give a subsidy for bridging the Mandamus right away*". G.E.T Shand had received some publicity by threatening to shoot Mr Jimmy Boyd, Chairman of the Kaikoura County Council if medical and other essential services could not be given better access to his family in the event of sickness or urgency.

Hon George Forbes advised that when the first lower bridge had been built they should meet with him to make arrangements for a subsidy for the second bridge.


After much arranging the construction for the first bridge was underway, it was constructed by Williamson & Co and completed in 1932 and officially opened by Marmaduke Bethell, Chairman of the Council. (Arthur Shand in Canterbury University Chronicle. Vol23.No9.1990)



Location of the two bridges crossing the Mandamus River



1990's photo looking down on the first bridge as it straddles the previously often uncrossable Mandamus River



1932 bridge over Mandamus River photo taken about 1933. Sheep and musterers seen on the bridge



The first bridge 2007.

1932 bridge with struts still in place

The second bridge - Arthur Lush

Once the first bridge had been completed in 1932, they approached Mr George Forbes to discuss the subsidy for the second bridge. He declared, "I cannot grant the loan I promised, our country is bankrupt." The Amuri County Council also couldn't help, replying that they had no funds available to assist. Bob Semple, Minister of Works was not happy with the councils decision, "Well", said the Minister of Works, "if you (the Council) cannot help, I will. We'll put up a bridge that will still be there when you and I are pushing up daises!" A Callender-Hamilton steel bridge was decided upon. At the time the price of steel was reasonable and tenders were called, however the Korean War had just started and the price of steel doubled. There was now no hope of building the bridge.

Finally Arthur Lush, a lecturer at Canterbury University, came to the rescue and offered to bring a group of engineering students from the University to build the suspension bridge as their practical project in the summer holidays. It was designed, constructed and completed by 1952 and offically opened by Charles Upham, V.C and Bar. (Arthur.C.Shand in Canterbury University Chronicle.Vol23.No9.1990)

OPENING CEREMONY HELD

BRIDGE

fixed suspension bridge built over the Mandamus river during last summer by engineering students of Canterbury University College was opened on Saturday by Mr. C. H. Up-Lesley, Diana and Edwyn Shand cross the wobbly old swing bridge with their pet sheep. The bridge was replaced by a vehicle bridge in 1952. ham, a former head shepherd at the nearby "Island Hill" station. About people attended.

Desi Christ pende taking enabl





Photos of the second Mandamus bridge, 2008







Charles Upham cutting the ribbon and officially opening the bridge.

Fencing

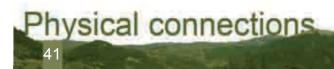
Around the 1880's major fencing projects were undertaken. Circumstances in the 1880's meant run holders had more money available. Fencing became a priority, partly driven by the fear of the sheep getting scab, and to stop the spread of rabbits. Up until then the run holders had relied on natural boundaries to keep the sheep on their property, such as rivers, beech forest and the territorial nature of merino. Men act as boundary keepers. Also lonely barking dogs were placed strategically with their kennels discouraging merino sheep from straying.

Tekoa was no exception. The Tekoa 1883-85 Account Book records Edgar Jones of the Upper Waiau Station (Summerdale) had to contribute half the cost of fencing materials, and errecting the boundary fence into position. The fence ran from the Mandamus River to the Dove River. 1326 iron standards were used and the fence contract was for 16 pounds per mile and required the fencers to pack fencing materials onto the fence line.

There were other new fences erected during this period on Tekoa to contain blocks of country in order to curtail wandering stock.



A.C Shand counting out after tailing. 1969. Tim Cullwick, Ray Marshall, Warren Grimwood in the background



Cultural

On the Balmoral Block and the Dampier there are signs of early Maori habitation, such as small pieces of green stone and two large greenstone adzes, what would appear to be a stone anchor, large and defined grooves for the flax ropes. (McRae.S *The Glens of Tekoa*)

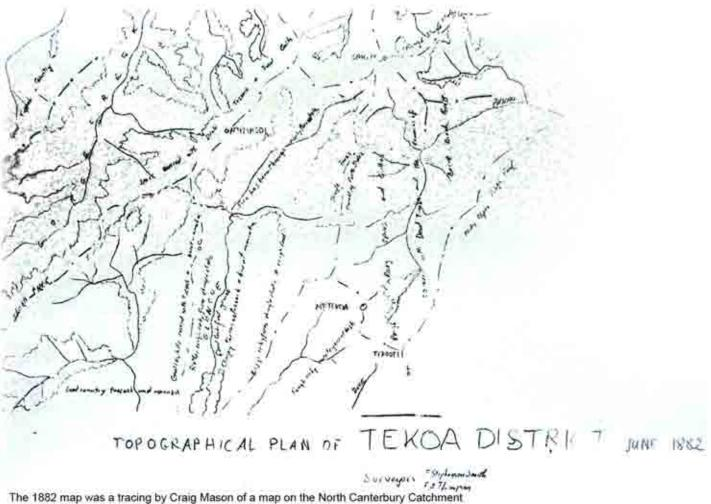
Stands of kowhai and ti kouka (cabbage tree) through the Mandamus are associated with old sites special to the Waitaha. For this place is an old pathway between what we know as Nelson and Canterbury

Census data from April 1891, shows that the stations within the Pahau Riding Area were: Balmoral, Culverden, Culverden Estate(part), Glens of Tekoa, Kaiwarra, Pahau, River Dove, Sanford Downs and St Leonards. A total population of 216, with 146 men and 70 females.

At the Glens of Tekoa there were 12 men and 10 females. At the River Dove - 5 Men.



Prow of Island Hills Syncline, Makare and Peter Ruka with Diana Shand in the middle, 2000.



Board Files (the map possibly no longer exists).

The stables 1912 The cookhouse 1912






Island Hills Station David Thomas 1948 Oil on paper

The woolshed built 1912



Island Hills Homestead A.M Darling 1938 The oak tree where head shepherd Angus McLeod's two children were buried, over 100 years ago.



Tekoa homestead and sodhouse

The cookhouse


Glens of Tekoa 1963 Brownie Davidson

Tekoa brick


kitn

Oh, the bold hills, and the brave hills, And the hills of a thousand songs. Oh, the cruel hills, and the tough hills. And the hills where my heart belongs. Where the sheep find feed and contentment. And the keas fly free and wild, Where the cattle browse in the gullies, And the air is soft and mild. Let my children know the mountains, And learn to love them true. Let my children know the valleys, And trust and love them too.

-Shona McRae (Glens of Tekoa 1968)



Austin A.Deans 1950. He painted the Mandamus River when it was slightly discoloured. A large Mandamus flood reached bank to bank across the river bed



Ruby Stratton 1949. The painter was the local stock agent's wife.

Looking up stream to Mt Nicholson, the larger than life garage was 1 1/2km from the Island Hills Homestead, sited on the bank of the Mandamus River. No other garage was closer to the homestead. The visible two plank bridge was the Island Hills lifeline when the river flooded (Note the road goes to the river ford, not to cross the bridge).



Island Hills Station next to the Dove River Water colour by David Thomas, 1948



This is considered to be at the junction of the Mandamus and Hurunul Rivers. James Preston working for Reid and Bryant whose homestead was at the junction of the Pahau River with the Hurunui River.

The Gorge of the Hurunui James Preston 1854 Watercolour 9x11 1/4 inches

The inscription reads, "Staid in this bush near the gorge of the Hooroonoey for 39 days by myself cutting posts. Bryant came occasionally with the bullocks for a load. Bryant and myself at dinner. 1854." The Mandamus River The same as always

The river glistening in the sun, The pool a deeper blue, set by Where curves the water. Children run Race along beneath blue sky Straight into the waiting cool. Cries of joy and sweet delight Come floating now around the pool Summer sounds of youth and might, Happy sounds that tell us tales Of days gone by when they were young. Before the time of power and mails. When life was quiet, and songs were sung Around camp fires at end of day, On summer nights when all was still. Oh, happy years so long away: Be yours to comfort and fulfill The longing in my heart oft-times That children now may sometimes feel The music as the river rhymes The goodness as the waters heal.

-Shona McRae



The Mandamus River looking downstream and at the Arthur Lush bridge. (1990's)



Dove River confluence

The Mandamus River with part of the Little Organ in the background.



The Mandamus River (2007)



Looking upsteam with beech forest edging the river and kanuka forest regenerating back to beech forest. The spurs of Nicholsons Knob in the background

Connections with place

Over the years and decades there are many people who have, visited, seen, worked, horse trekked, tramped and traversed the beautiful landscape around Glens of Tekoa and Island Hills. Many many memories have been created and shared by the people ordinary and famous, groups and individuals who have been and spent time in this Catchment.

Captain Charles Hazlitt Upham

Captain Charles Hazlett Upham VC and Bar. Island Hills head shepherd for 3 years prior to WWII, he later remarked that it was hard to believe he had been paid for those years which he had worked, he felt as if he was on a perpetual holiday. The work was, however, often arduous, requiring stickability as this account illustrates. Yearly Arthur Shand worried the Island Hills sale ewes would get trapped behind an unbridged, flooded Mandamus River preventing them reaching the annual Culverden sale. Upham therefore was required to start early for that sale, to which buyers from all over Canterbury came. For a week or so with his horse and dogs he would drive sheep very slowly over the 23 miles. Sleeping beside the mob to keep them together, thus eliminating the risk of the Island Hills sheep missing reaching the Culverden sale yards in time.

When WWII broke out the younger Shand brothers Alan, Maurice and Edwyn served under Charles Upham in the same regiment. Captain Upham was present with Lieutenant Edwyn Shand when he died at Ruweisat Ridge, El Alamein, Egypt. After the war Charles Upham officially opened the 1952 bridge over the Mandamus River.



Richard Ormond and friend in front, Mollie and Charlie Upham rear left, Dick Ormond, Olga and Arthur Shand at the old Valley Camp 8 April 1973. The men stayed there for a week cooking on the open fire and yarning about old times while the boys went shooting.



Brian Mason

Dr Brian Mason in January 2000 on a visit to NZ brought his wife to show her Island Hills. This was 51 years after he had as a University of Canterbury lecturer brought up the first of the student geology field trips in 1949. Based at the Island Hills Cookhouse the field trips have returned in May ever since. They come to look at the complex geology within the Mandamus Catchment and surrounding area. Dr Brian Mason as a student made Island Hills the centre of his geological studies. In 2003 Canterbury University gave him a Honorary doctorate some years after he had retired as head of Geology with the Smithsonian Institute.



Island Hills Station Homestead February 2000 Taken by Brian Mason

John Pascoe

John Pascoe in the early 1930's would lead members of the Christchurch Mountaineering Club on tramps from the end of the formed car road which stopped at the confluence of the Mandamus River with the Hurunui River. From there they would tramp at the head of the Mandamus Catchment. This had to be done after work finished on Saturdays, there was no 40 hour week then. The tramps by necessity started from the tin (goods) shed on the outside of the gorge. This was because no car was able to access Tekoa or Island Hills with the multiple Mandamus River crossings and minimalistic dray road. On reaching Island Hills the cook at the cookhouse gave them an early evening meal. On they would tramp to the newly built Valley Camp Hut about 9 miles upstream. There they would sleep in relays at the 7 bunk hut before climbing in the head of the Catchment which included Skid-dadle, the Organ Range and Nicholson's Knob before making their way down the Mandamus River to the waiting bus and would head home ready for Monday's working week.

Professor Arnold Wall

Professor Amold Wall (1869-1966) carried out a number of botanical collecting trips to Island Hills. Chair of English Languages and literature, he was both passionate and an advocate for distinctive plant heritage.

Shona McRae

Shona McRae was the wife of William Dampier (Bill) McRae of Glens of Tekoa. She always said she had a close association with three major stations along the Hurunui River. She was the eldest daughter of Leslie (LRC) and Mina McFarlane of Kaiwara. Her father gave his wife Mina the Lakes Station which Shona grew to know intimately. Later when Mina McFarlane died, the Lakes Station in the Catchment of the North Branch of the Hurunui River was left to her 18 grandchildren including Shona's three children Robyn, Beau and Katy. Furthermore, Tekoa until 1938 had included all land draining the Catchment on the North side of the Hurunui River to Lake Sumner. Shona wrote a number of books including 1968 'Glens of Tekoa', then 'Gone for Good' 1985, then in 1993 she wrote 'Source to the Sea' about the Hurunui River. In 1969 she also wrote 'Katy One Summer'.

Leslie C McFarlane

Leslie (LRC) McFarlane owned Kaiwara Station on the Hurunui River and also Lakes Station in the North Branch of the Hurunui River. He was the father of Shona McRae and author of many books including 'Amun'.

Guy Mannering

Guy Mannering a professional photographer was an uncle of Georgie, Beau McRae's wife. Guy illustrated with photographs Shona McRae's book 'Katy One Summer' which was set at Glens of Tekoa.

Tom Shand

Thomas (Tom) Shand, a cousin of Arthur Shand visited Island Hills a number of times before and after becoming cabinet minister in Keith Holyoak's National Government.

Tim Wallis

Sir Tim Wallis' mother Janice and Aunt Betsy, nee Blunden, were also cousins of Arthur Shand and Tom Shand. Tim and his sister Josephine were friends as well as relations. When deer were thick in the Mandamus Catchment, Tim used his helicopter for shooting and later for capturing deer.

Lance McCaskill

Lance McCaskill was passionate in his crusades for better protection of New Zealand's indigenous flora and fauna and was a pioneer in soil conservation. He considered that flooding in the lower reaches of rivers was linked to erosion in the mountains. He came to Island Hills and Summerdale (Glynn Wye) a number of times in the 1950's and 1960's looking at eroded mountains in the upper catchment and to see the work being done for pasture management. He was also the author of 'Molesworth' and other books and pamphlets.

Professor Walker as a Lincoln College lecturer on soil science, came also to see the soil husbandry being undertaken.



Summerdale Hut, Betsy Blunden and Fred Parson about 1931.She is recognised as the first professional alpine woman guide in the world. She guided in the Mount Cook region.



Lance McCaskill, Arthur Shand and others beside the Monk. (Korari Downs) The view looks across the Dove River to Nicholson Knob in the background.

Elsie Locke

Elsie Locke (1912-2001) was a woman whose drive turned her dreams into reality. She was an impressive amateur historical researcher and author of numerous books including "*Runaway Settlers*". She also wrote '*Discovering the Morrisons*' pioneer history of William Morrison and his family, Elsie's ancestors. The family in the story makes their way up the Hurunui River then down the West Coast. Elsie was still tramping in her 80's including a tramp with the Christchurch Tramping Club to the hills in the Mandamus River headwaters. To give her daughter, Alison, a backcountry holiday she took the job as a temporary shepherd and shearers' cook at Glens of Tekoa in January 1961.

Penny Goddard

Penny Goddard in 2007 became the second New Zealand woman to climb Everest. As a friend of the family, from childhood she visited Island Hills with her grandmother and other members of her family.



Culverden Cubs

Culverden Cubs visited and explored at Island Hills in March 1992.

Saturday 20th Febuary 1993, the Order of St John held its annual Garden Party Gala at the property of Glens of Tekoa. The annual garden party gala is the St Johns main fundraising event and provides the bulk of their funds to operate their ambulance which is based in Culverden. Georgy McRae says she is extremely pleased to offer the property as a venue sees it as a token of appreciation for

the help the community offered during the August snow storms."

The Kiwi Conservation Club, junior Forest and Bird members walked out

St Johns Ambulance Gala and Garden Party



Cubs under the oak tree



Cubs at Island Hills

St Johns Ambulance Garden Party at Glens of Tekoa



KCC at Bush Hut 1992

Yahoo Bike Race

Kiwi Conservation Club

to the Bush Hut in 1992.

Yahoo Bike Race holds a yearly bike race which started in 2002 and is limited to 600 participants. Photo showing all the cars parked at Island Hills Station then they took off racing to the hills.





Canterbury University

Since 1949 second-year Geology students have had an annual field trip to Island Hills Station. The students spend two weeks studying the geology and formations in the area. Since about 2000 some students stay in the Glens of Tekoa Cookhouse.

Other groups include

Balmoral Pony Club and other pony clubs

Numerous tramping clubs, eg. Christchurch, Catholic and Peninsula tramping clubs

Historic Places Society and other historical groups

Riccarton Primary and High school, Burnside High, Amuri Area School and Hawarden School groups, Marsden Girls College visited and went on a horse trek.

Womens Division of Federated Farmers

Numerous bus tours from Christchurch

Forest and Bird

Farm Forestry Association

Garden Clubs



sketching the old Island Hills home- 1960 at Glens of Tekoa stead. They were staying at Glens of Tekoa Cookhouse, 1992

2007 Canterbury geology students studying the rocks below the Arthur Lush bridge, Mandamus River



Hawarden Area School studen! The Baimoral Pony Club Camp in January

Commercial Ventures at Island Hills

Over the years, as well as being a sheep station Island Hills Station has supplemented its income by integrating fourism through horse treks and tramping ventures, fourism is now an important part of farm management



Island Hills Safaris

During the years 1968-1972, Island Hills ran horse trekking tours and wild game hunting trips. As the trek guide, Lesley Shand led trekkers up the bushclad hills and into the isolated river valleys.



Ready to go. Outside the Bush Hut 1970



Trekkers near Clay Knob



Lesley Shand with Trooper initiated, managed and guided these horse treks



Hurunui High Country Walking Track

This high country walking track was created by Dan and Mandy Shand opening in Febuary 2003. They spent 2 ½ years clearing a track and preparing for the trampers to come and enjoy the beautiful surroundings. The Track covers 30km over three nights and takes you through many different types of vegetation and landscapes including farmland, beech forest and sub-alpine terrain.



Dan, Mandy and Amalyia

Photos of different parts of the walking track 2007



Bush Hut



New Valley Camp







Bibliography

Bibliography:

Bowie.N. Mick Bowie, The Hermitage Years, 1969. Dai Nippon Printing Co. Ltd. Hong Kong

Canterbury University Chronicle. Vol 25, No 9. 14th June 1990.

Ensor. R. Much Ado: A century in Hanmer Springs 1883-1983. 1983. Hanmer Springs Centennial Committee.

Environment Canterbury PL5C/0021

Frengley. G.A.G. Adjustments to Island Hills, 1970. Tussock Grassland Institution. Journal Dec 1970.

Gardner W.J. The Amuri A County History, 1983. Whitcombe and Tombs Ltd Christchurch

Harding M. A Report on ecological values and recommendations for protection for Somerdale Pastoral Lease. Prepared for the Royal Forest and Bird Society. March 1998. (Contract Report No.98/107)

Historic Places Trust. http://www.historic.org.nz/Register/ListingDetail.asp?RID=268&sm=

Jones.E. Autobiography of an Early Settler in New Zealand, 1933 Wellington

Kearvell.J. Inventory of Historic Places on North Canterbury High Country Runs, 1994. For Historic Resources Unit Department of Conservation. Project 0176/01 TFG

Locke.E. Discovering the Morrisons. 1976 Elsie Locke.

MacDonald. G.R. Dictionary of Canterbury Biographies, Canterbury Museum, New Zealand.

MacFarlane. L.R.C. Amuri, The County-Old Times and Old People, 1946 Christchurch

McRae S. The Glens of Tekoa, 1968. Raven Press Christchurch

McRae.S. Katy one Summer. 1969. Dai Nippon Printing Co Ltd. Hong Kong

McRae.S. Gone for Good, 1985 Bascands Commercial Print Christchurch

McRae. S. Hurunui Source to the Sea. 1993 Caxton Press Christchurch

Ministry for the Environment Report 560. 2004

Moody, S. Take the High Road, NZ Life and Leisure. Issue 9, Sept/Oct 2006. RM Williams Auckland

Mould.R.J. Structure and kinematics of late Cenozoic deformation along the Western margin of the Culverden Basin, North Canterbury, New Zealand. 1992. unpublished MSc Thesis

New Zealand Geological Survey Department of Scientific and Industrial Research, January 1964. Published by the Department of Scientific and Industrial Research.

Sheet 18.

Patterson R.S. A Sock In My Stew, 1991. Rangiora Printing Services Ltd.

Preston James: A Colonial Primitive. Exhibition selected by Hamish Keith. The Auckland City Art Gallery. 1959.

Tekoa Diaries and Account Books, Canterbury Museum

Appendices

Copy of: Kesley Shand Island Hills Broony Md Millan. Collected But LIZ Woods Britony was in charge of DSIR Therearian for many years. Culverden.

Species collected at "Island Hills", Mandamus River, N. Canterbury.

Specimens filed at DSIR herbarium, Lincoln.

B : Bush Stream, S : Shingle Stream and lake, 0 : Organ Stream and

: Organ Stream and ridge to The Organ

* naturalised

Ferns

Asplenium flabellifolium 0 A. hookerianum var. colensoi 0 A. richardii 0 Blechnum minus 0 B. chambersii 0 B. fluviatile B, O B. vulcanicum S B. sp.2 mountain kickic 0 Botrychium millefolium в

* Dryopteris filix-mas B, 0 Grammitis billardierei B G. poeppigiana 0 Histiopteris incisa s Hypolepis ambigua S 0 H. millefolium Lycopodium fastigiatum в L. volubile S Ophioglossum coriaceum Polystichum vestitum 0

Gymnosperms

Podocarpus halli1 B

Dicotyledons

Acaena agnipila 0 A. anserinifolia B, 0 A. caesiiglauca B A. glabra 0 A. inermis B B, S A. juvenca A. novae-zelandiae в Aristotelia serrata В Brachycome sinclairii 0 Carmichaelia angustata B. 0 Carpodetus serratus 0 Cassinia leptophylla В Celmisia spectabilis В Clematia forsteri B, 0 Colobanthus acicularis 0 Coprosma (page 2)

в, о

2.

Coprosma linariifolia C. lucida в C. microcarpa B, 0 C. aff. parviflora sp.t. S C. rhamnoides B, 0 C. rugosa в. 0 Corokia cotoneaster B, O Craspedia uniflora 0 Cyathodes colensoi 0 0, 5 C. juniperina Dracophyllum uniflorum 0 Epilobium brunnescens ssp. brunnescens 0 E. brunnescens ssp. minutiflorum B E. chionanthum s E. macropus E. melanocaulon 0 E. pubens 0 E. rotundifolium Fragaria vesca 0 Gaultheria antipoda в G. depressa var. novae-zelandiae B believed to be an undescribed gention Gentiana oorymbifora 0 Geranium microphyllum S Geum leiospermum з Gingidia montana 0 Gnaphalium audax S G. limosum O. S Gonocarpus montanue B Griselinia littoralis 0 Hebe brachysiphon 0 H. raoulii B H. salicifolia S H. traversii B, O Helichrysum intermedium Hoheria lyallii 0 Hydrocotyle novae-zelandiae s в, о Kunzea ericoides Lagenifera cuneata L. strangulata в Leptinella dioica S Leptospermum scoparium в, о Mycelis muralis в Myosotis petiolata в Myrsine divaricata в Nertera depressa в Nothofagus fusca S N. menziesii 0 Olearia avicenniaefolia B, 0 0. nummularifolia B, 0 Oreomyrrhis ramosa S Oxalis magellanica 0 Parahebe lyallii B, 0 Pimelea oreophila 0 Pittosporum divaricatum B Potentilla anserinoides S Pseudopanax anomalus в P. arboreus в P. crassifolius 0 Ranunculus glabrifolius B, S R. membranifolius B R. reflexus 0 Raoulia glabra B R. hookeri B

Monocotyledons

Carex dissita s S C. maorica C. secta S. B C. solandri 0 Chionochlos conspicua в Dichelachne crinita 0 Eleocharis acuta S Elymus narduroides 0 Hierochloe redolens 0 Isolepis pottsii 0 Lachnagrostis filiformis var. semiglabra 0 Libertia ixioides 0 Luzula picta var. pallida в Potamogeton cheesemanii S Pterostylis banksii Rytidosperma gracile 0 Schoenus pauciflorus (pendant form of Moore & Edgar 1970, p. 194) в Thelymitra Trisetum "slender" 0, S Uncinia uncinata 0

4.

Collectors

21 February 1977 Bush Stream

B.H.Macmillan D.L.Betham P.M.C.Douglass B.Douglass

11-16 March 1991

Bush Stream Shingle Stream Organ Stream and ridge to The Organ

B.H.Macmillan E.H.Woods

From Bryony McMillan. Collected by Bryony and Liz Woods.

SCIENTIFIC NAMES OF SPECIES CITED IN TEXT

akiraho		
blue tussock		
bracken	Pteridium esculentum	
bristle tussock	Rytidosperma setifolium	
broadleaf		
broadleaved snow tussock		
broom		
browntop		
bush lawyer		
carpet grass		
	Corallospartium crassicaule	
cotton daisy		
creeping pohuehue		
edelweiss		
fescue tussock		
fuchsia		
golden speargrass		
gorse		
kanuka		
kohuhu		
koromiko		
kowhai		
lancewood	Pseudopanax crassifolius	
manuka		
matagouri		
midribbed snow tussock		
	Nothofagus solandri var. cliffortioides	
mountain flax		
mountain inaka	Dracophyllum uniflorum	
mountain ribbonwood	Hoheria Ivallii	
mountain wineberry		
mouse-ear hawkweed		
native broom		
penwiper	Notothlaspi rosulatum	
prickly mingimingi	Cvathodes iuniperina	
prickly shield fern	Polystichum vestitum	
putaputaweta red beech		
red beech	Peraxilla tetrapetala	
red-flowering mistletoe	and the second se	
red woodrush	Luzula Fuja	
sheep's sorrel	Rumex acetosetta	
silver beech		
slim snow tussock	Chionochloa macra	
snowberry		
snow lotara		
sweet vernal		
tauhinu		
three-finger	Pseudopanax colensoi	
loe toe		
lutu		
wilding pines	Pinus sp.	
woolly moss		
vellowwood	Coprosma linariifolia	
Yorkshire fog	II down town two	

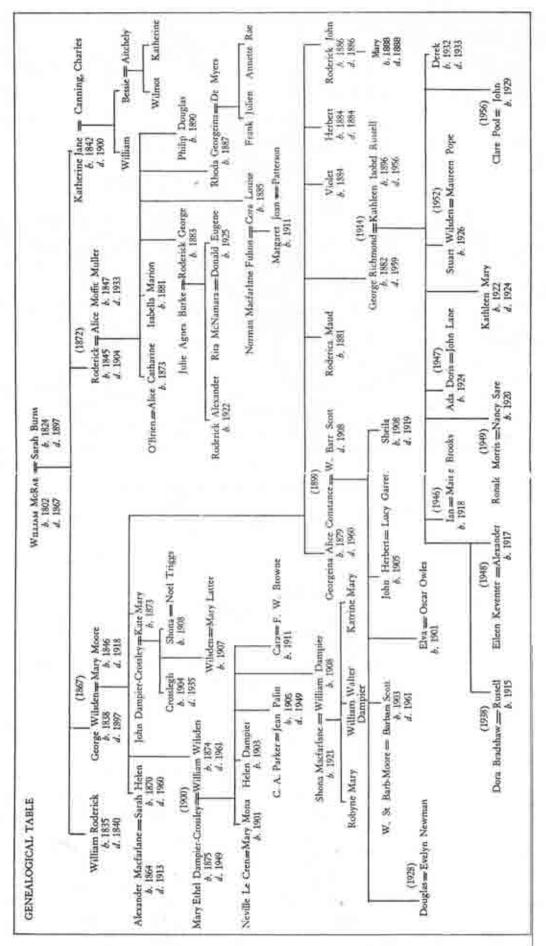
Somerdale Station: A Report on Ecological Values. Prepared for Forest and Bird by Mike Harding, March 1998

Mandamus Study Area		
Land Cover Database Name	Polygon Count	Sum Hectares
Forest Harvested	1	2.2
River	1	3.4
Pine Forest - Open Canopy	1	4.9
Deciduous Hardwoods	3	5.4
Broadleaved Indigenous Hardwoods	3	10.1
Landslide	11	21.1
Afforestation (imaged, post LCDB 1)	2	36.6
River and Lakeshore Gravel and Rock	5	68.6
Gorse and Broom	13	90.7
Alpine Grass-/Herbfield	12	120.8
Pine Forest - Closed Canopy	10	130.0
Afforestation (not imaged)	3	131.1
Depleted Tussock Grassland	16	139.3
Other Exotic Forest	2	181.0
Sub Alpine Shrubland	25	427.2
Alpine Gravel and Rock	82	985.5
High Producing Exotic Grassland	13	1066.7
Tall Tussock Grassland	62	2510.1
Low Producing Grassland	25	2690.1
Indigenous Forest	62	3136.7
Manuka and or Kanuka	102	5215.0
Catchment Area		16976.4

(Table of map on page 24)

Source LCDBZ. S. Thompson





By Lucas Associates Report for North Canterbury Branch Royal Forest & Bird

Jessica Liddle & Di Lucas www.lucas-associates.co.nz March 2008



Funded by The Canterbury Community Trust

Acknowledge information provided by

The Hurunui District Council, Lesley Shand, Diana Shand, Ian Lynn, and Jaime Shulmeister.